



UNIT 9 103 GLENWOOD DRIVE, THORNTON NSW 2322 Phone: 02 4964 4886



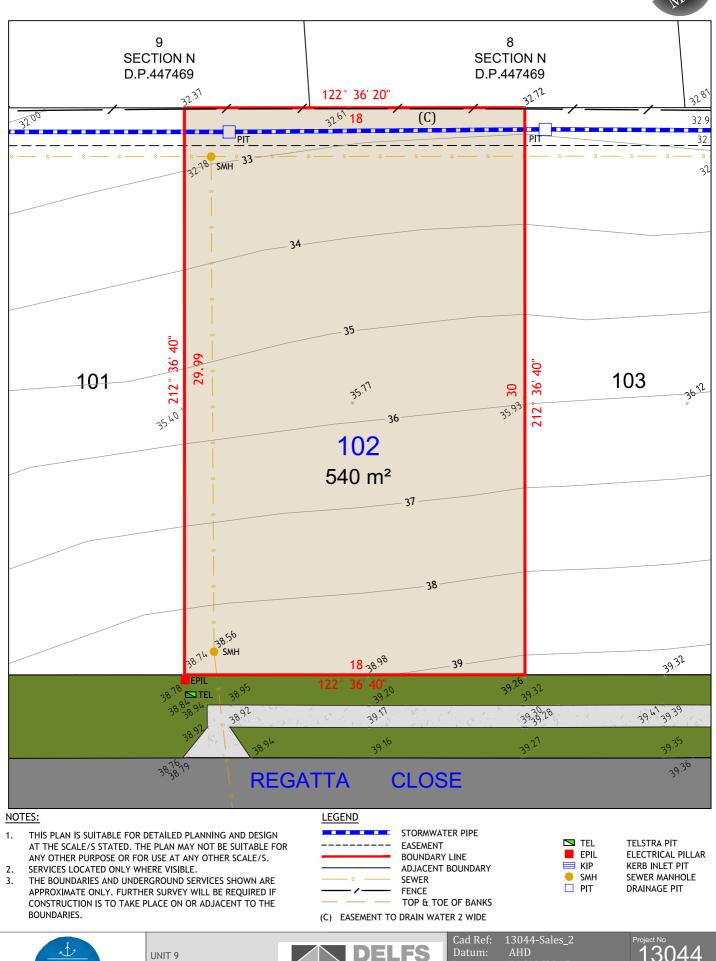
ad Ref: 1304 atum: AHE ate: 01/0 cale: 1:20

13044-Sales_2 AHD 01/08/2015 1:200 A4

3044

1

Revisio



EILLY'S DOCKOUT EST. 2015 The MACOUNT

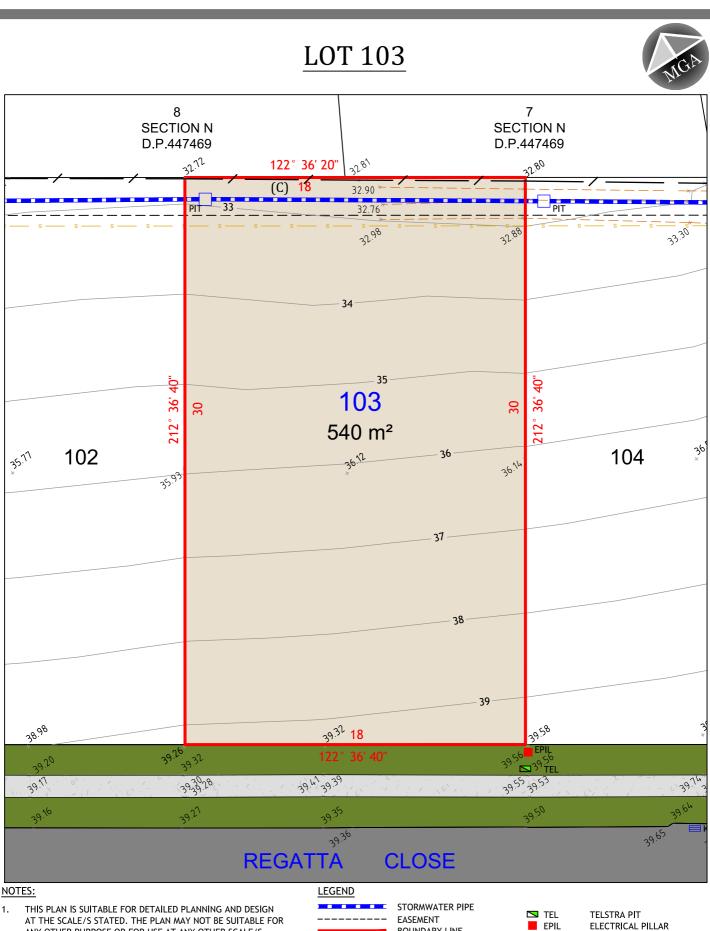
UNIT 9 103 GLENWOOD DRIVE, THORNTON NSW 2322 Phone: 02 4964 4886
 Cad Ref:
 13044

 Datum:
 AHD

 Date:
 01/0

 Scale:
 1:200

AHD 01/08/2015 1:200 A4 Project No 13044 Drawing No Rev 1



- 1. AT THE SCALE/S STATED. THE PLAN MAY NOT BE SUITABLE FOR ANY OTHER PURPOSE OR FOR USE AT ANY OTHER SCALE/S. SERVICES LOCATED ONLY WHERE VISIBLE. 2.
- 3. THE BOUNDARIES AND UNDERGROUND SERVICES SHOWN ARE APPROXIMATE ONLY. FURTHER SURVEY WILL BE REQUIRED IF CONSTRUCTION IS TO TAKE PLACE ON OR ADJACENT TO THE BOUNDARIES.



UNIT 9 103 GLENWOOD DRIVE, THORNTON NSW 2322 Phone: 02 4964 4886



BOUNDARY LINE

SEWER

FENCE

(C) EASEMENT TO DRAIN WATER 2 WIDE

ADJACENT BOUNDARY

TOP & TOE OF BANKS

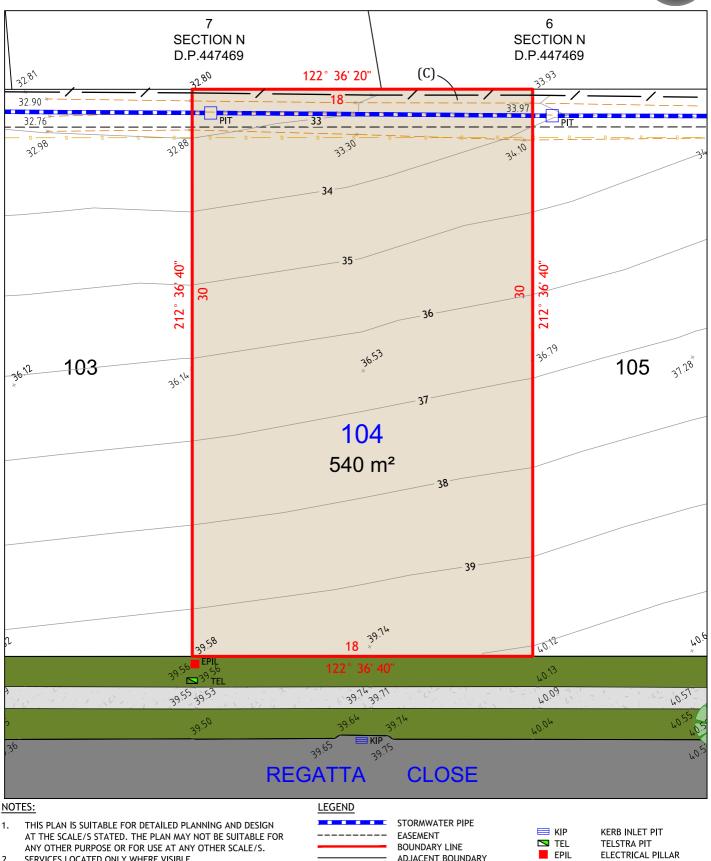
13044-Sales_2 Datum: Date: Scale:

AHD 01/08/2015 1:200 A4

D PIT



DRAINAGE PIT



SERVICES LOCATED ONLY WHERE VISIBLE. 2.

3. THE BOUNDARIES AND UNDERGROUND SERVICES SHOWN ARE APPROXIMATE ONLY. FURTHER SURVEY WILL BE REQUIRED IF CONSTRUCTION IS TO TAKE PLACE ON OR ADJACENT TO THE BOUNDARIES.



UNIT 9 103 GLENWOOD DRIVE, THORNTON NSW 2322 Phone: 02 4964 4886



(C) EASEMENT TO DRAIN WATER 2 WIDE Datum: Date:

ADJACENT BOUNDARY

TOP & TOE OF BANKS

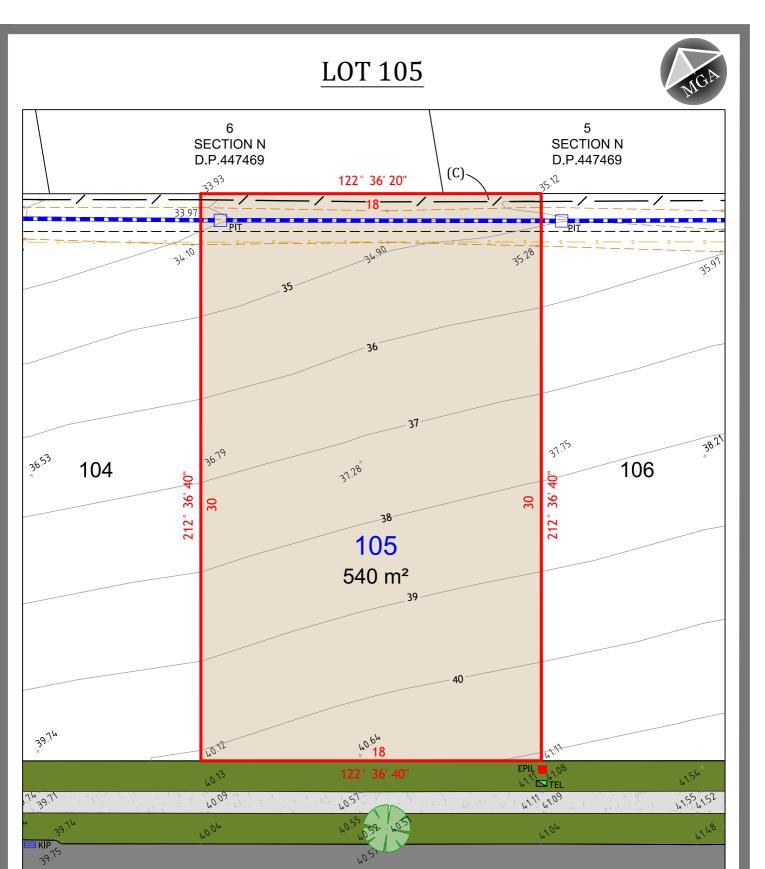
SEWER

FENCE

13044-Sales_2 AHD 01/08/2015 1:200 A4

D PIT

ELECTRICAL PILLAR DRAINAGE PIT



CLOSE REGATTA

LEGEND

NOTES:

- 1. THIS PLAN IS SUITABLE FOR DETAILED PLANNING AND DESIGN AT THE SCALE/S STATED. THE PLAN MAY NOT BE SUITABLE FOR ANY OTHER PURPOSE OR FOR USE AT ANY OTHER SCALE/S.
- SERVICES LOCATED ONLY WHERE VISIBLE. 2.
- 3. THE BOUNDARIES AND UNDERGROUND SERVICES SHOWN ARE APPROXIMATE ONLY. FURTHER SURVEY WILL BE REQUIRED IF CONSTRUCTION IS TO TAKE PLACE ON OR ADJACENT TO THE BOUNDARIES.



UNIT 9 103 GLENWOOD DRIVE, THORNTON NSW 2322 Phone: 02 4964 4886



(C) EASEMENT TO DRAIN WATER 2 WIDE Datum: Date:

STORMWATER PIPE

ADJACENT BOUNDARY

TOP & TOE OF BANKS

BOUNDARY LINE

EASEMENT

SEWER

FENCE

13044-Sales_2 AHD 01/08/2015 1:200 A4

🔲 KIP

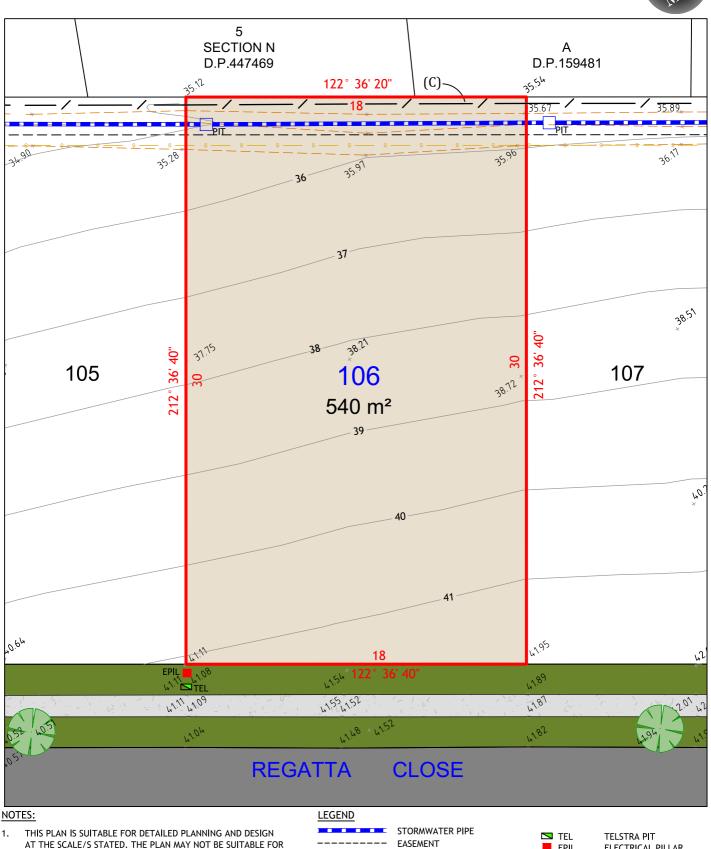
🗖 TEL

EPIL

KERB INLET PIT TELSTRA PIT ELECTRICAL PILLAR DRAINAGE PIT

3044

1



- AT THE SCALE/S STATED. THE PLAN MAY NOT BE SUITABLE FOR ANY OTHER PURPOSE OR FOR USE AT ANY OTHER SCALE/S. 2. SERVICES LOCATED ONLY WHERE VISIBLE.
- 3. THE BOUNDARIES AND UNDERGROUND SERVICES SHOWN ARE APPROXIMATE ONLY. FURTHER SURVEY WILL BE REQUIRED IF CONSTRUCTION IS TO TAKE PLACE ON OR ADJACENT TO THE BOUNDARIES.



UNIT 9 103 GLENWOOD DRIVE, THORNTON NSW 2322 Phone: 02 4964 4886



Cad Ref: 130 Datum: AH Date: 01 Scale: 1:2

BOUNDARY LINE

SEWER

FENCE

(C) EASEMENT TO DRAIN WATER 2 WIDE

ADJACENT BOUNDARY

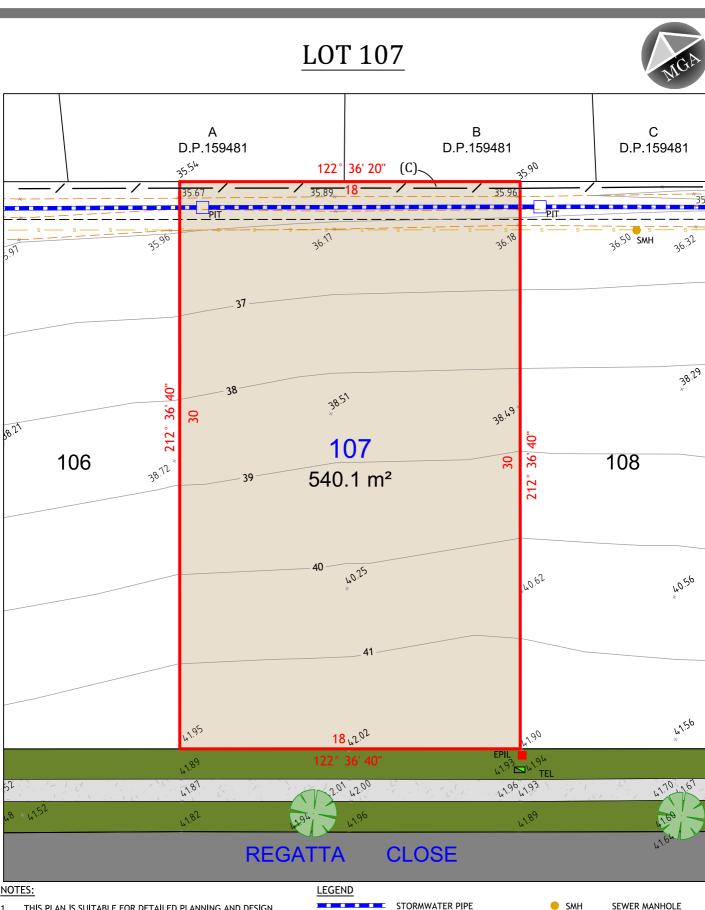
TOP & TOE OF BANKS

13044-Sales_2 AHD 01/08/2015 1:200 A4

EPIL

TELSTRA PIT ELECTRICAL PILLAR DRAINAGE PIT

> 3044 ^{ving No Revision} 1 1



NOTES:

- 1. THIS PLAN IS SUITABLE FOR DETAILED PLANNING AND DESIGN AT THE SCALE/S STATED. THE PLAN MAY NOT BE SUITABLE FOR ANY OTHER PURPOSE OR FOR USE AT ANY OTHER SCALE/S.
- SERVICES LOCATED ONLY WHERE VISIBLE. 2.
- 3. THE BOUNDARIES AND UNDERGROUND SERVICES SHOWN ARE APPROXIMATE ONLY. FURTHER SURVEY WILL BE REQUIRED IF CONSTRUCTION IS TO TAKE PLACE ON OR ADJACENT TO THE BOUNDARIES.



UNIT 9 103 GLENWOOD DRIVE, THORNTON NSW 2322 Phone: 02 4964 4886





EASEMENT BOUNDARY LINE ADJACENT BOUNDARY SEWER FENCE

TOP & TOE OF BANKS

Datum: Date:

(C) EASEMENT TO DRAIN WATER 2 WIDE



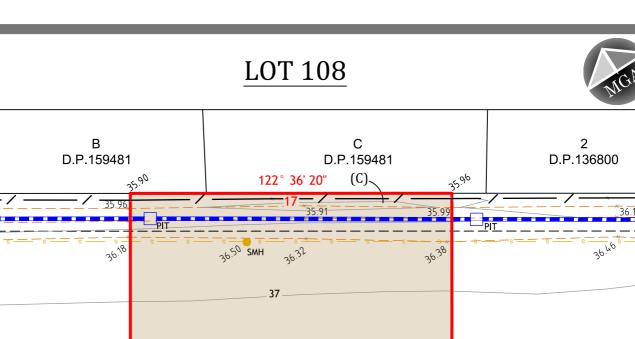
13044-Sales_2 AHD 01/08/2015 1:200 A4

🗖 sv

EPIL

SEWER MANHOLE TELSTRA PIT ELECTRICAL PILLAR DRAINAGE PIT





38

38.29

108

510.1 m²

40.56

41.56

17

41.70 1.67

1 47.6

LEGEND

REGATTA

40



5^

40.25

42.02

01 200

41.96

1. THIS PLAN IS SUITABLE FOR DETAILED PLANNING AND DESIGN AT THE SCALE/S STATED. THE PLAN MAY NOT BE SUITABLE FOR ANY OTHER PURPOSE OR FOR USE AT ANY OTHER SCALE/S.

38.⁴⁹

212°36\40"

30

40.62

1.90

EPIL HANNER

41.89

41.96,193

107

- SERVICES LOCATED ONLY WHERE VISIBLE. 2.
- 3. THE BOUNDARIES AND UNDERGROUND SERVICES SHOWN ARE APPROXIMATE ONLY. FURTHER SURVEY WILL BE REQUIRED IF CONSTRUCTION IS TO TAKE PLACE ON OR ADJACENT TO THE BOUNDARIES.



UNIT 9 103 GLENWOOD DRIVE, THORNTON NSW 2322 Phone: 02 4964 4886



CONSULTING SURVEYORS

Datum: Date:

13044-Sales_2 AHD 01/08/2015

6

30.01 212°36'

40.92

4.22 41.32

128

41.24

SWH

EPIL

DIT

SV 🖂

39

41

CLOSE

STORMWATER PIPE

ADJACENT BOUNDARY

BOUNDARY LINE

EASEMENT

SEWER

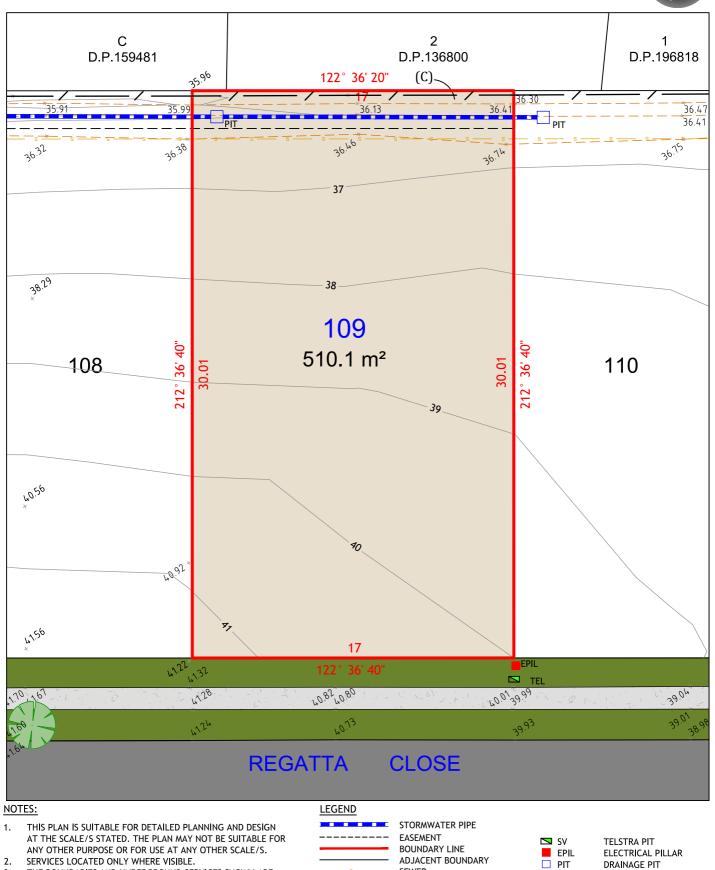
FENCE

SEWER MANHOLE TELSTRA PIT ELECTRICAL PILLAR DRAINAGE PIT

40.82 40.80

40.73

109



- SERVICES LOCATED ONLY WHERE VISIBLE. 2.
- 3. THE BOUNDARIES AND UNDERGROUND SERVICES SHOWN ARE APPROXIMATE ONLY. FURTHER SURVEY WILL BE REQUIRED IF CONSTRUCTION IS TO TAKE PLACE ON OR ADJACENT TO THE BOUNDARIES.



UNIT 9 103 GLENWOOD DRIVE, THORNTON NSW 2322 Phone: 02 4964 4886



SEWER

FENCE

(C) EASEMENT TO DRAIN WATER 2 WIDE

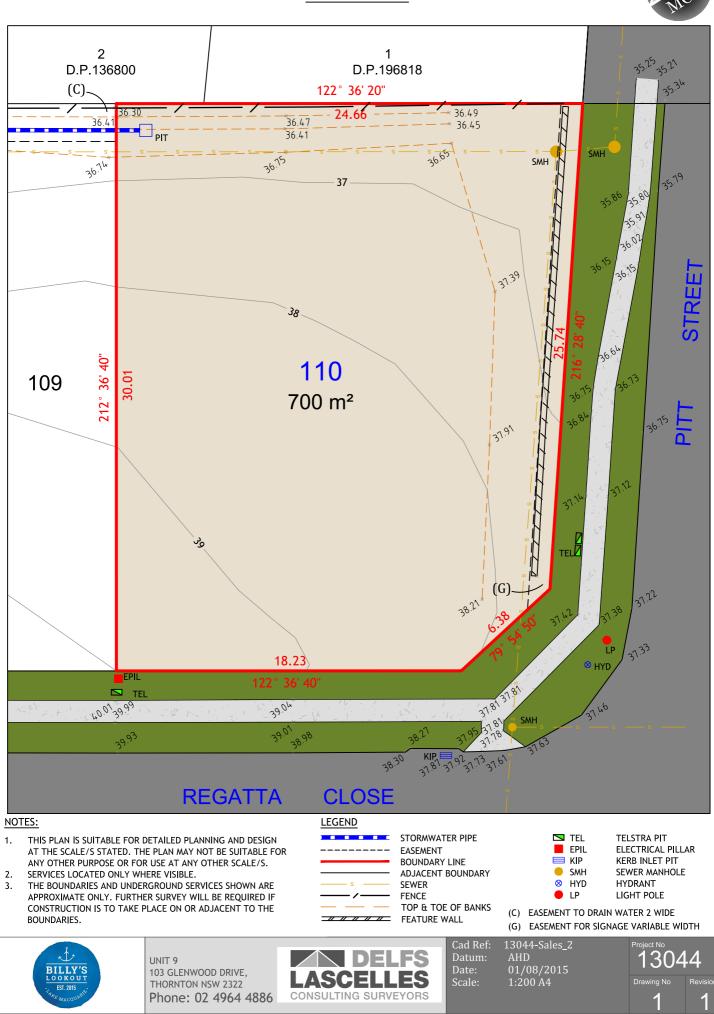
TOP & TOE OF BANKS

13044-Sales_2 Datum: Date: Scale:

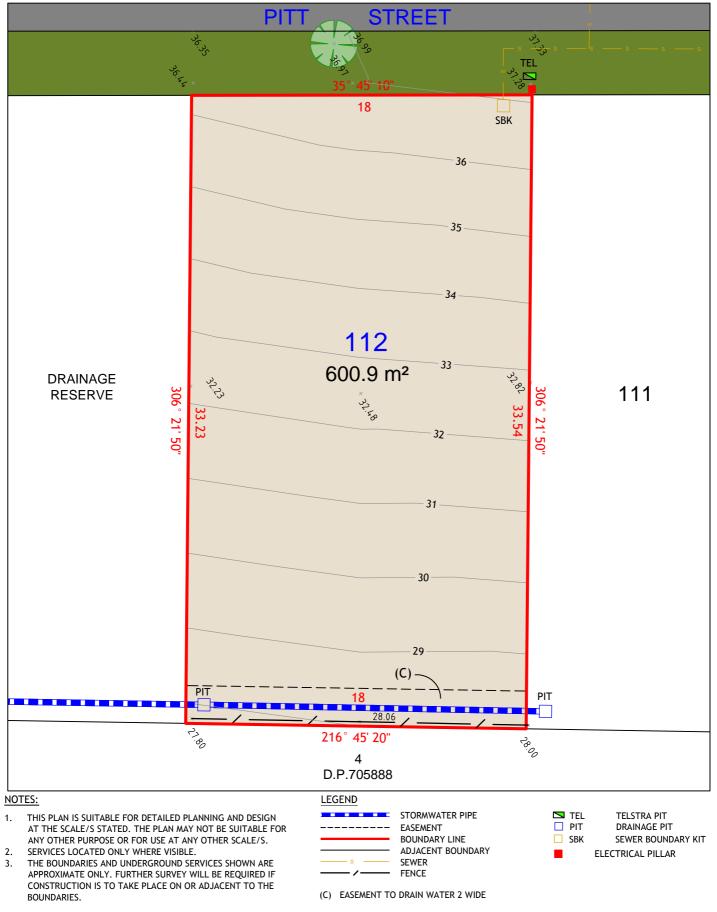
AHD 01/08/2015 1:200 A4



DRAINAGE PIT









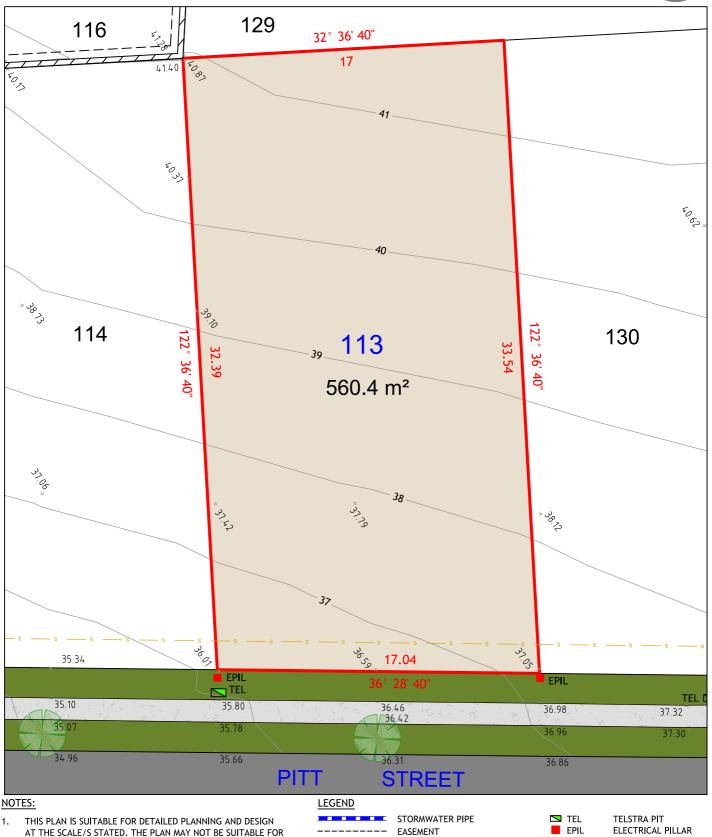
UNIT 9 103 GLENWOOD DRIVE, THORNTON NSW 2322 Phone: 02 4964 4886



AHD 01/08/2015 1:200 A4







AT THE SCALE/S STATED. THE PLAN MAY NOT BE SUITABLE FOR ANY OTHER PURPOSE OR FOR USE AT ANY OTHER SCALE/S.

SERVICES LOCATED ONLY WHERE VISIBLE. 2.

3. THE BOUNDARIES AND UNDERGROUND SERVICES SHOWN ARE APPROXIMATE ONLY. FURTHER SURVEY WILL BE REQUIRED IF CONSTRUCTION IS TO TAKE PLACE ON OR ADJACENT TO THE BOUNDARIES.



UNIT 9 103 GLENWOOD DRIVE, THORNTON NSW 2322 Phone: 02 4964 4886



-s -

Datum: Date:

BOUNDARY LINE

RETAINING WALL

SEWER

ADJACENT BOUNDARY

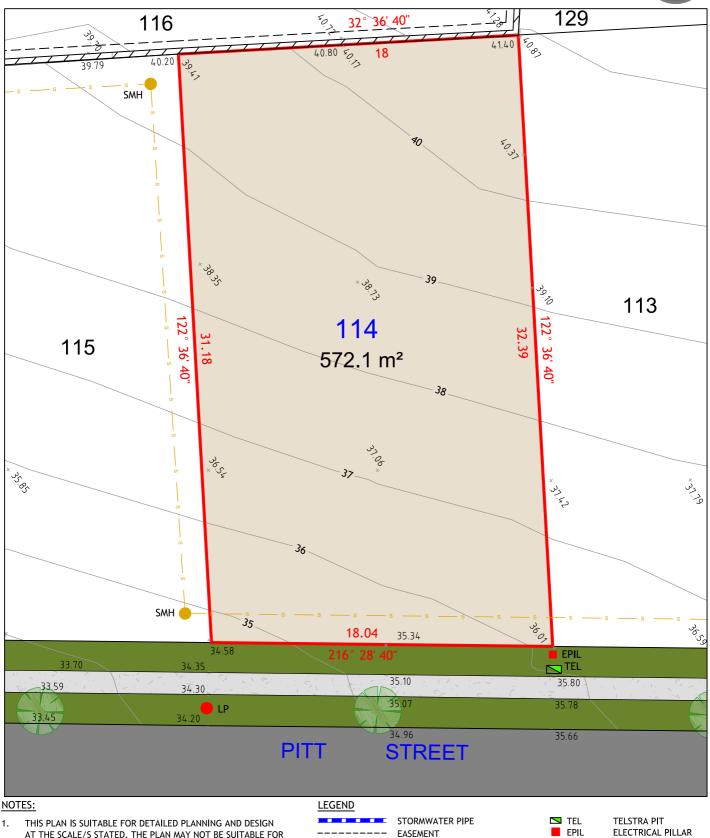
AHD 01/08/2015 1:200 A4

SMH

LP

ELECTRICAL PILLAR SEWER MANHOLE LIGHT POLE

> 3044 Revisior 1 1



- AT THE SCALE/S STATED. THE PLAN MAY NOT BE SUITABLE FOR ANY OTHER PURPOSE OR FOR USE AT ANY OTHER SCALE/S. SERVICES LOCATED ONLY WHERE VISIBLE. 2.
- 3. THE BOUNDARIES AND UNDERGROUND SERVICES SHOWN ARE APPROXIMATE ONLY. FURTHER SURVEY WILL BE REQUIRED IF CONSTRUCTION IS TO TAKE PLACE ON OR ADJACENT TO THE BOUNDARIES.



UNIT 9 103 GLENWOOD DRIVE, THORNTON NSW 2322 Phone: 02 4964 4886



-s -

EASEMENT

SEWER _____ RETAINING WALL

BOUNDARY LINE

ADJACENT BOUNDARY

Datum: Date: AHD 01/08/2015 1:200 A4 ELECTRICAL PILLAR SEWER MANHOLE LIGHT POLE

3044

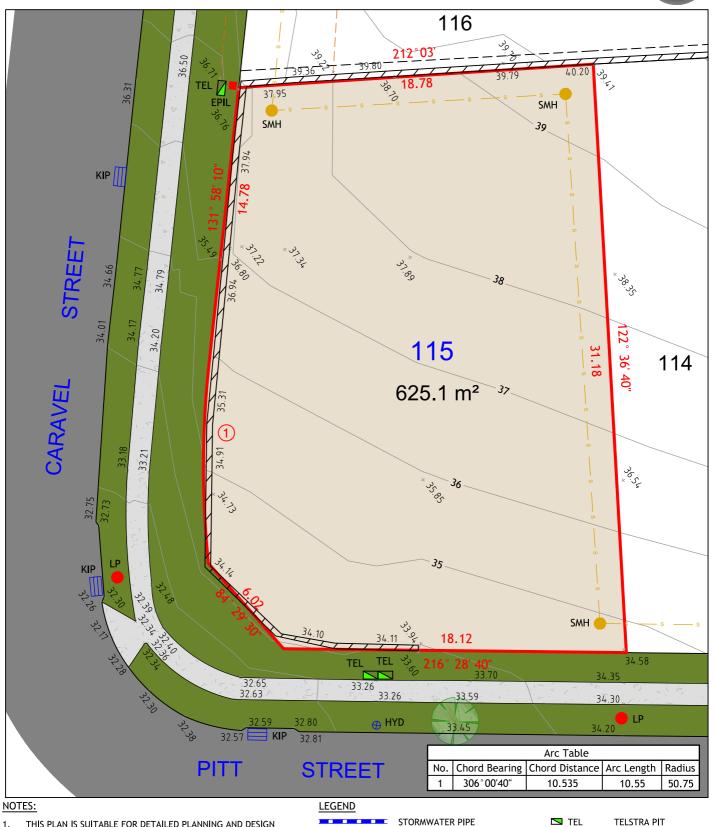
1

Revisior

1

SMH

LP



- THIS PLAN IS SUITABLE FOR DETAILED PLANNING AND DESIGN AT THE SCALE/S STATED. THE PLAN MAY NOT BE SUITABLE FOR ANY OTHER PURPOSE OR FOR USE AT ANY OTHER SCALE/S.
 SERVICES LOCATED ONLY WHERE VISIBLE.
- THE BOUNDARIES AND UNDERROUND SERVICES SHOWN ARE APPROXIMATE ONLY. FURTHER SURVEY WILL BE REQUIRED IF CONSTRUCTION IS TO TAKE PLACE ON OR ADJACENT TO THE BOUNDARIES.



UNIT 9 103 GLENWOOD DRIVE, THORNTON NSW 2322 Phone: 02 4964 4886



s

EASEMENT

SEWER

BOUNDARY LINE

RETAINING WALL

ADJACENT BOUNDARY

 Cad Ref:
 13044-Sales

 Datum:
 AHD

 Date:
 01/08/2015

 Scale:
 1:200 A4

EPIL

HYD

LP

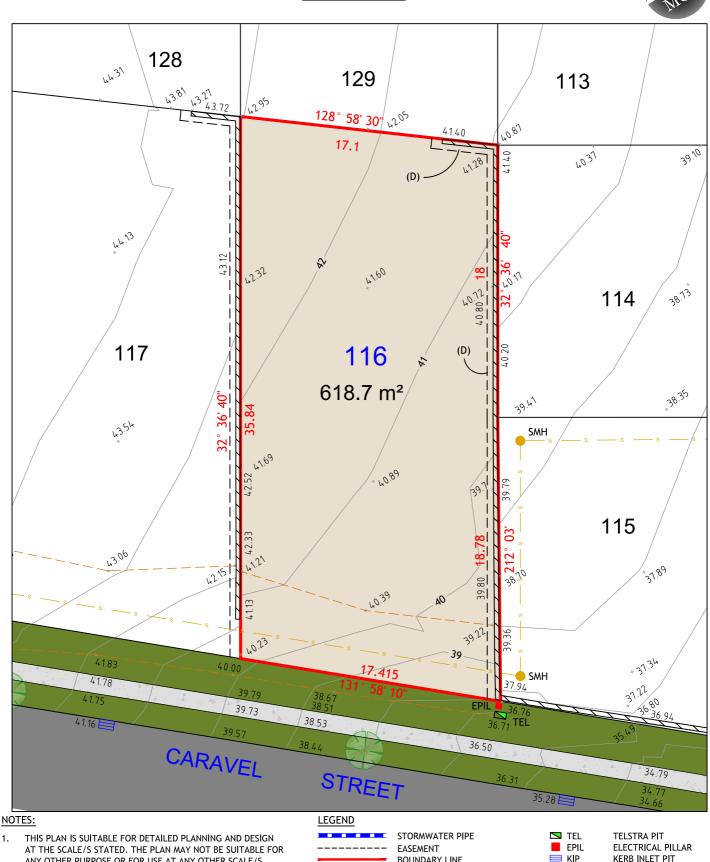
🔲 KIP

SMH

8

ELECTRICAL PILLAR KERB INLET PIT SEWER MANHOLE HYDRANT LIGHT POLE





KERB INLET PIT SEWER MANHOLE

ANY OTHER PURPOSE OR FOR USE AT ANY OTHER SCALE/S. SERVICES LOCATED ONLY WHERE VISIBLE. 2.

3. THE BOUNDARIES AND UNDERGROUND SERVICES SHOWN ARE APPROXIMATE ONLY. FURTHER SURVEY WILL BE REQUIRED IF CONSTRUCTION IS TO TAKE PLACE ON OR ADJACENT TO THE BOUNDARIES.



UNIT 9 103 GLENWOOD DRIVE, THORNTON NSW 2322 Phone: 02 4964 4886



s

BOUNDARY LINE

RETAINING WALL

SEWER

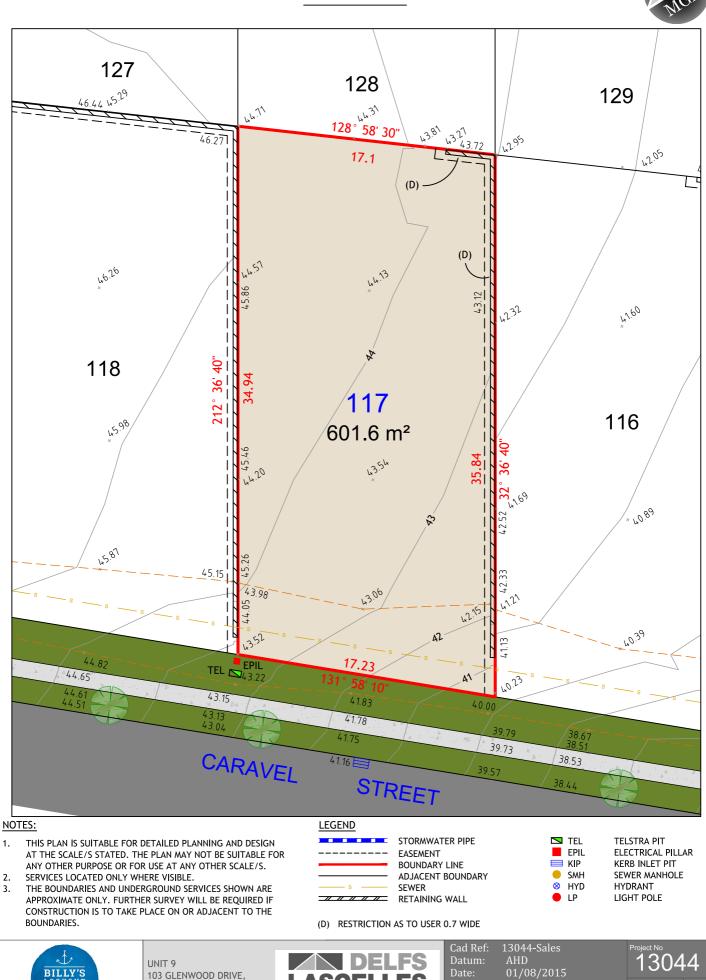
(D) RESTRICTION AS TO USER 0.7 WIDE

ADJACENT BOUNDARY

AHD 01/08/2015 1:250 A4

SMH







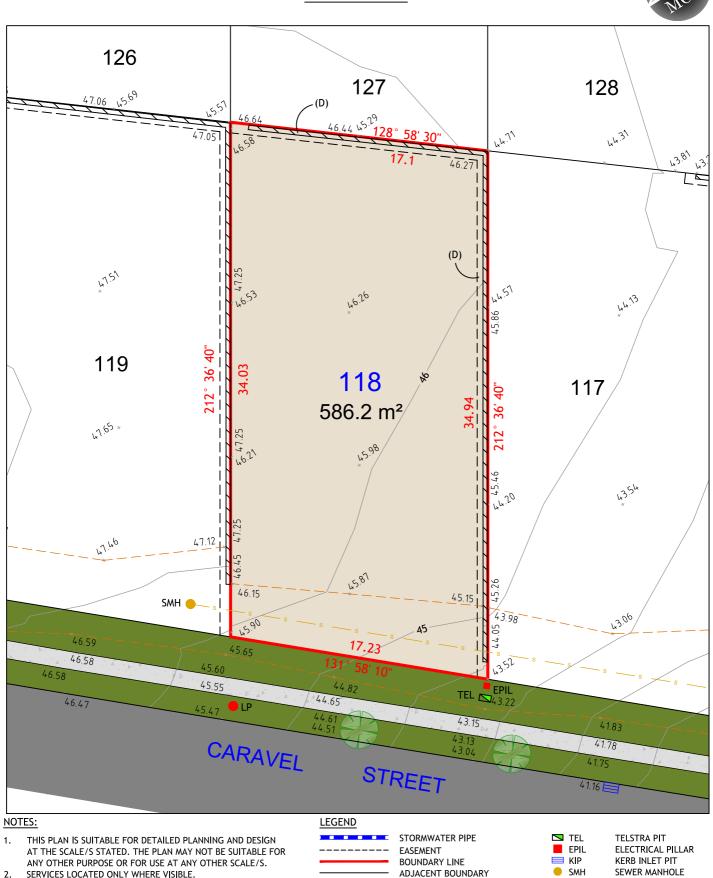
UNIT 9 103 GLENWOOD DRIVE, THORNTON NSW 2322 Phone: 02 4964 4886



AHD 01/08/2015 1:250 A4

Revisior

1



SERVICES LOCATED ONLY WHERE VISIBLE. 2.

3. THE BOUNDARIES AND UNDERGROUND SERVICES SHOWN ARE APPROXIMATE ONLY. FURTHER SURVEY WILL BE REQUIRED IF CONSTRUCTION IS TO TAKE PLACE ON OR ADJACENT TO THE BOUNDARIES.



UNIT 9 103 GLENWOOD DRIVE, THORNTON NSW 2322 Phone: 02 4964 4886



s

SEWER

RETAINING WALL

(D) RESTRICTION AS TO USER 0.7 WIDE Datum: Date:

AHD 01/08/2015 1:250 A4

 \otimes HYD

۲

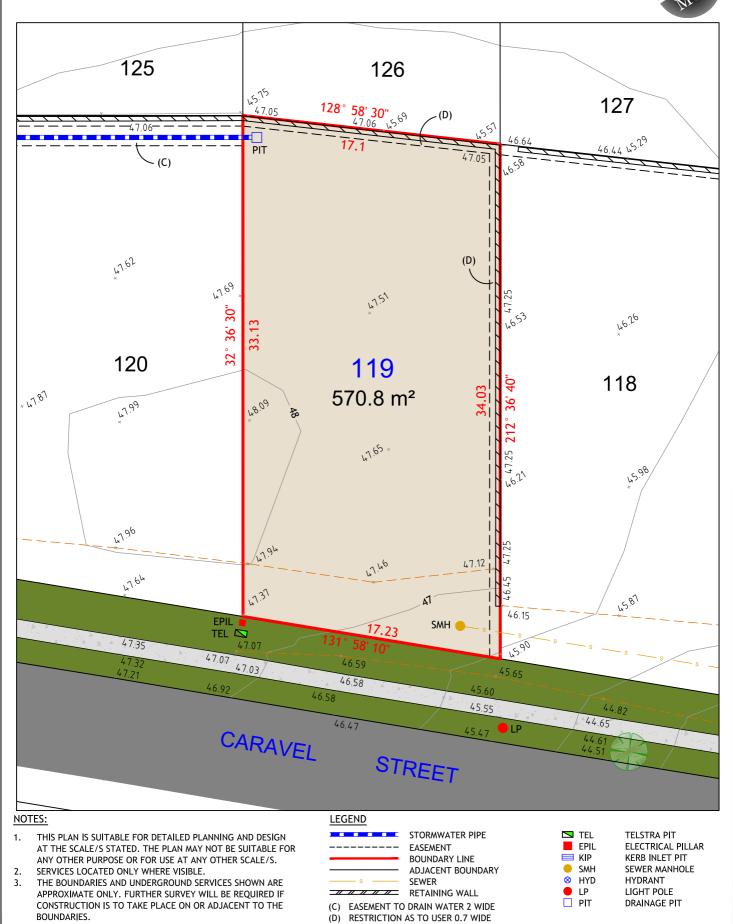
LP

SEWER MANHOLE HYDRANT LIGHT POLE

3044

1

Revisior





UNIT 9 103 GLENWOOD DRIVE, THORNTON NSW 2322 Phone: 02 4964 4886



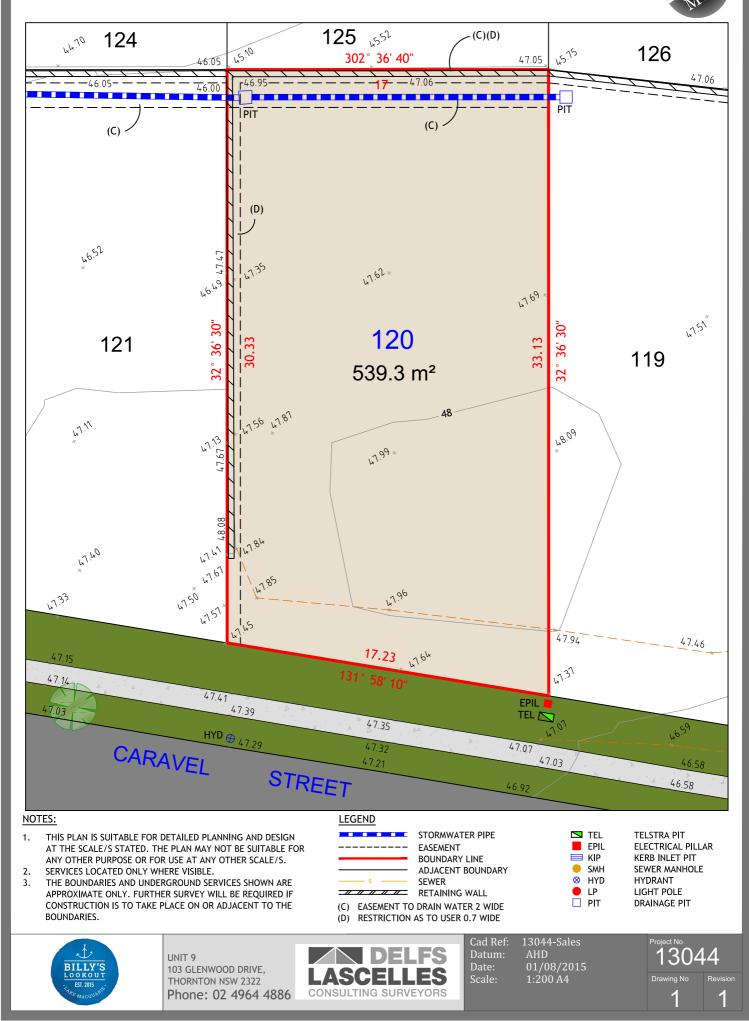
13044-Sales AHD 01/08/2015 1:250 A4

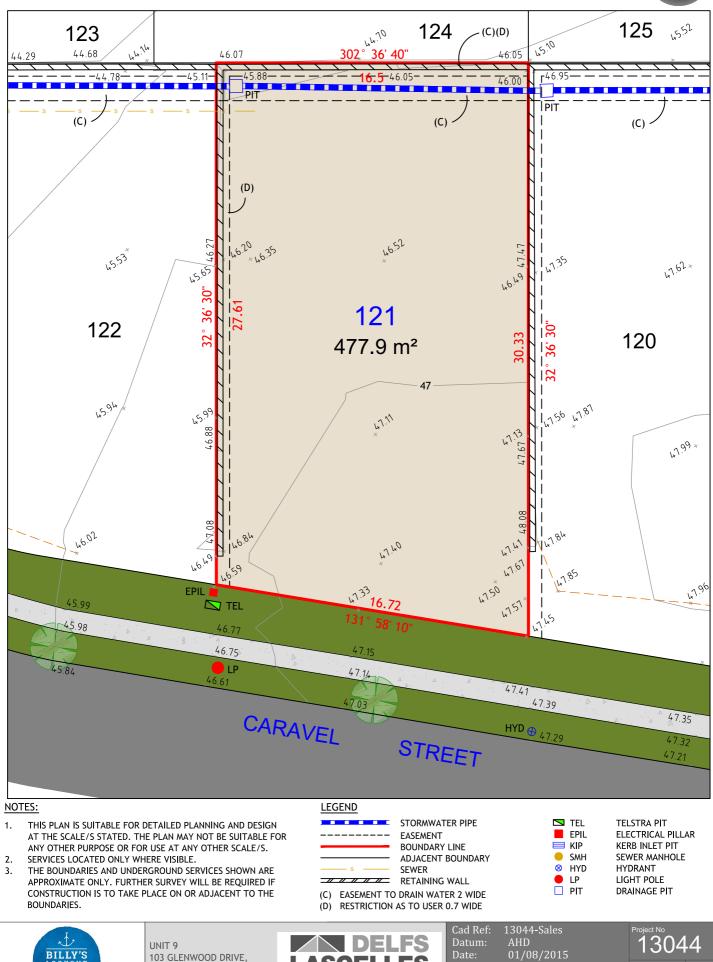
3044

1

1

Datum: Date: Scale:





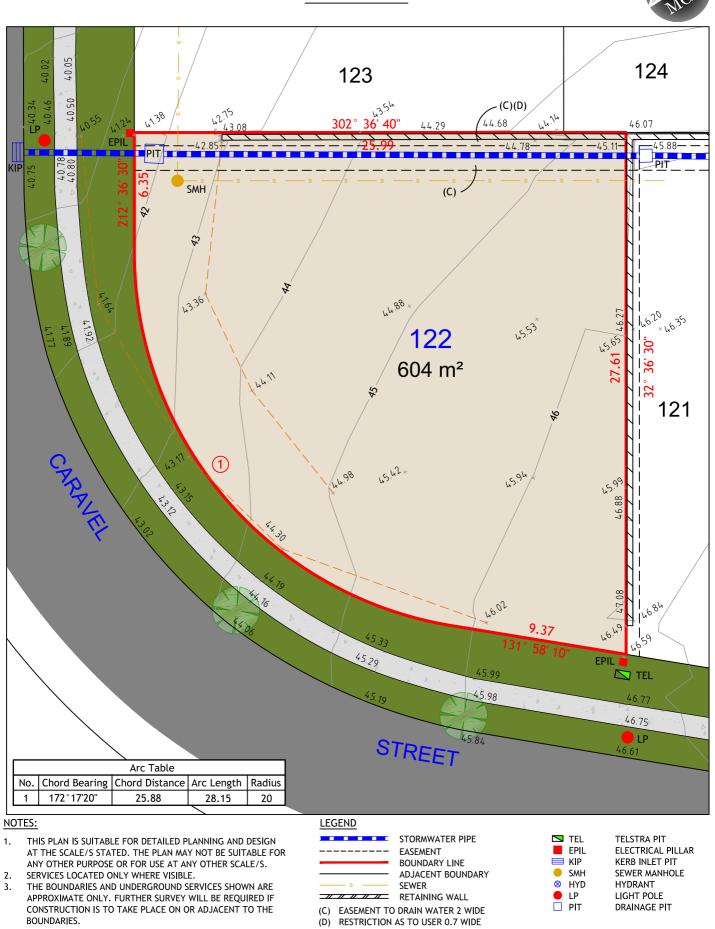
UNIT 9 103 GLENWOOD DRIVE, THORNTON NSW 2322 Phone: 02 4964 4886

BILLY



AHD 01/08/2015 1:200 A4

1





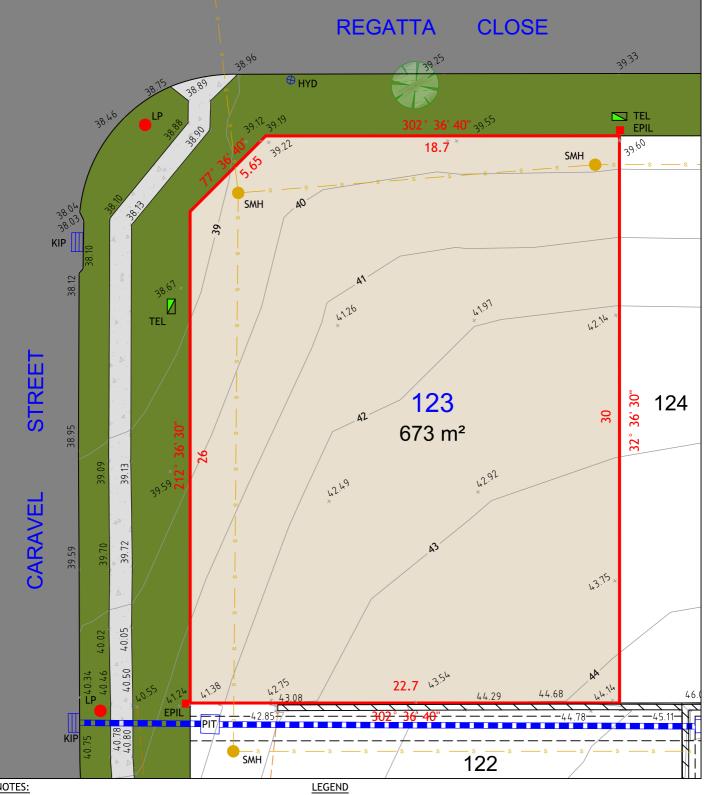
UNIT 9 103 GLENWOOD DRIVE, THORNTON NSW 2322 Phone: 02 4964 4886



AHD 01/08/2015 1:200 A4







NOTES:

1. THIS PLAN IS SUITABLE FOR DETAILED PLANNING AND DESIGN AT THE SCALE/S STATED. THE PLAN MAY NOT BE SUITABLE FOR ANY OTHER PURPOSE OR FOR USE AT ANY OTHER SCALE/S.

SERVICES LOCATED ONLY WHERE VISIBLE. 2.

3. THE BOUNDARIES AND UNDERGROUND SERVICES SHOWN ARE APPROXIMATE ONLY. FURTHER SURVEY WILL BE REQUIRED IF CONSTRUCTION IS TO TAKE PLACE ON OR ADJACENT TO THE BOUNDARIES.



UNIT 9 103 GLENWOOD DRIVE, THORNTON NSW 2322 Phone: 02 4964 4886



s

RETAINING WALL Datum: Date:

STORMWATER PIPE

BOUNDARY LINE

ADJACENT BOUNDARY

EASEMENT

SEWER

AHD 01/08/2015 1:200 A4

🗖 TEL

🔲 KIP

LP
PIT

SMH

 \otimes

EPIL

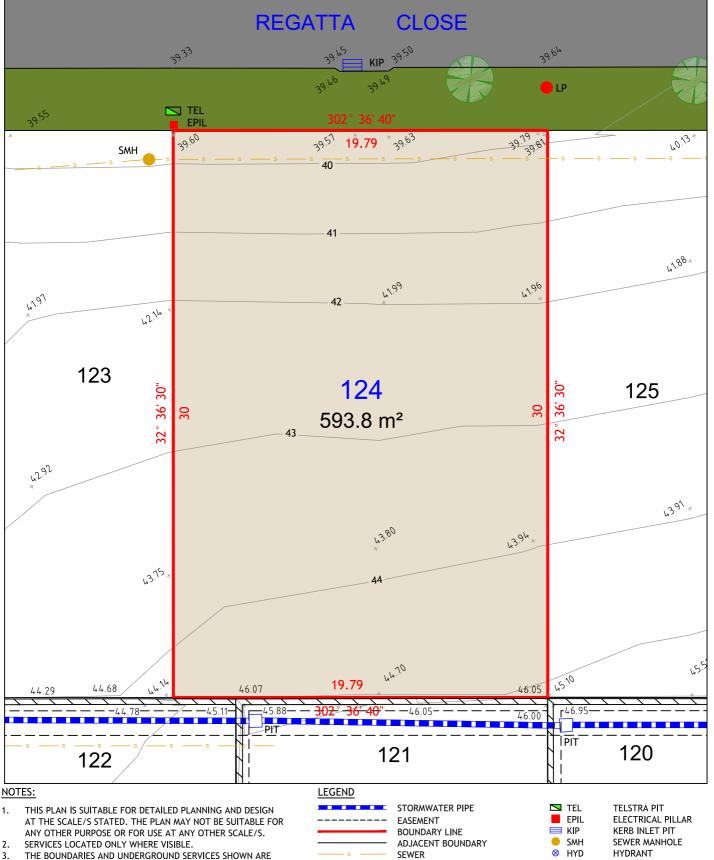
HYD

TELSTRA PIT ELECTRICAL PILLAR KERB INLET PIT SEWER MANHOLE HYDRANT LIGHT POLE DRAINAGE PIT

3044

1





 THE BOUNDARIES AND UNDERGROUND SERVICES SHOWN ARE APPROXIMATE ONLY. FURTHER SURVEY WILL BE REQUIRED IF CONSTRUCTION IS TO TAKE PLACE ON OR ADJACENT TO THE BOUNDARIES.



UNIT 9 103 GLENWOOD DRIVE, THORNTON NSW 2322 Phone: 02 4964 4886



RETAINING WALL

: 13044-Sales AHD 01/08/2015 1:200 A4

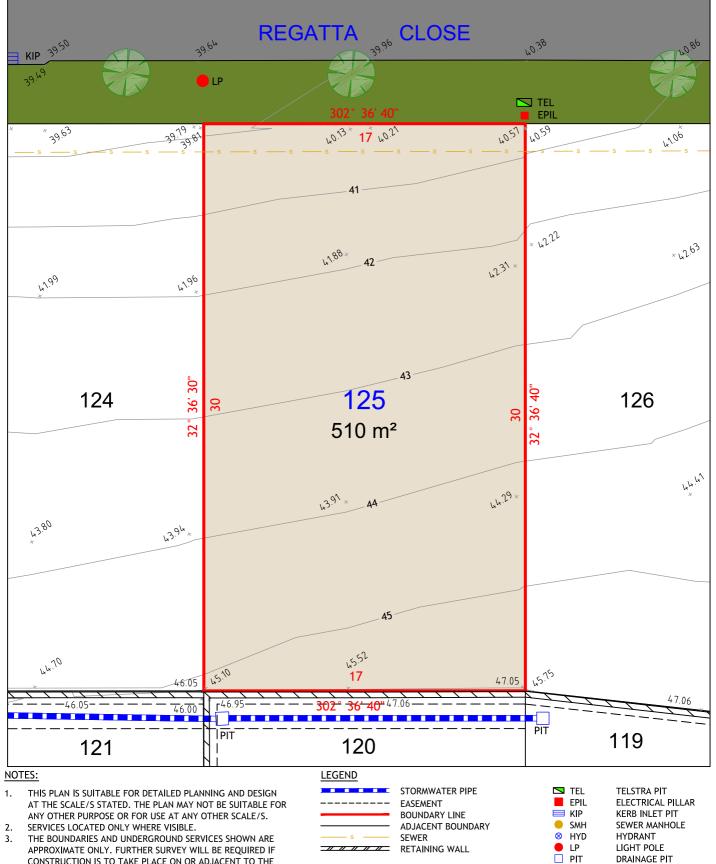
LP
 PIT

oject No 13044 rawing No Revisio 1 1

LIGHT POLE

DRAINAGE PIT





CONSTRUCTION IS TO TAKE PLACE ON OR ADJACENT TO THE BOUNDARIES.



UNIT 9 103 GLENWOOD DRIVE, THORNTON NSW 2322 Phone: 02 4964 4886

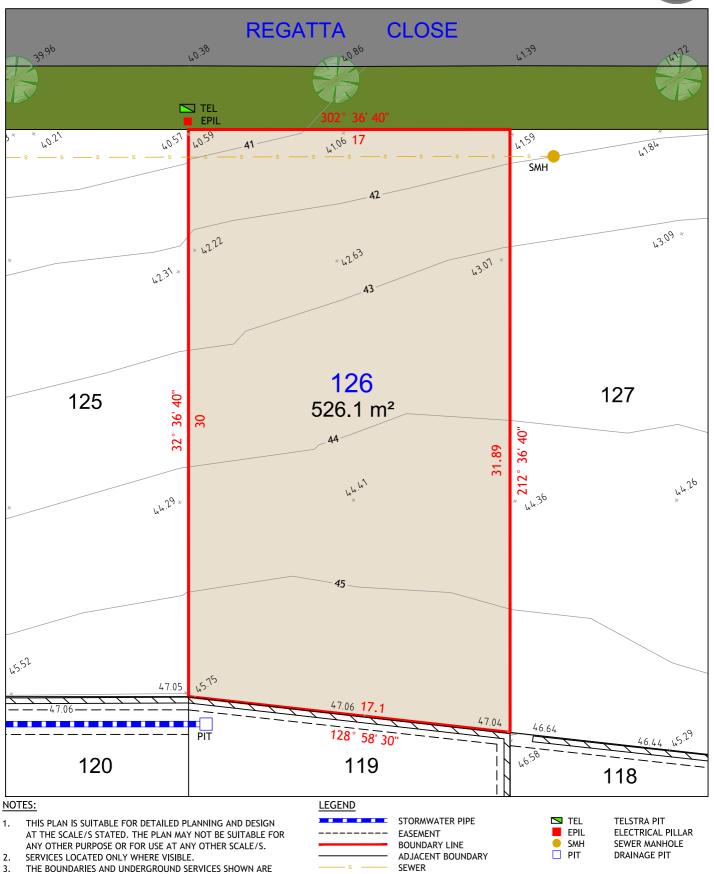


AHD 01/08/2015 1:200 A4

DRAINAGE PIT

3044

1



 SERVICES LOCATED ONLY WHERE VISIBLE.
 THE BOUNDARIES AND UNDERGROUND SERVICES SHOWN ARE APPROXIMATE ONLY. FURTHER SURVEY WILL BE REQUIRED IF CONSTRUCTION IS TO TAKE PLACE ON OR ADJACENT TO THE BOUNDARIES.

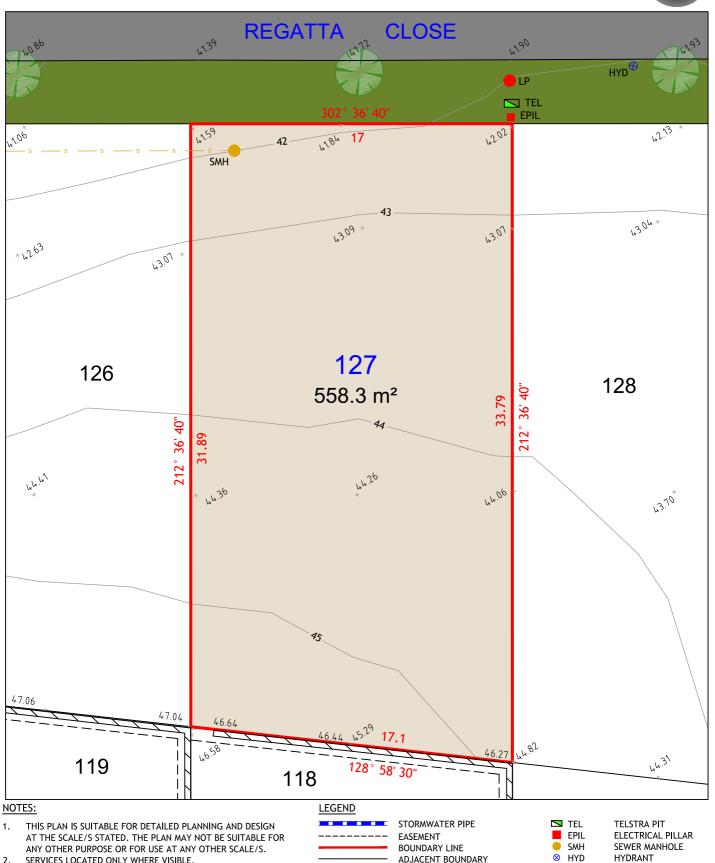


UNIT 9 103 GLENWOOD DRIVE, THORNTON NSW 2322 Phone: 02 4964 4886



RETAINING WALL

: 13044-Sales AHD 01/08/2015 1:200 A4 Project No 13044 Drawing No Revisi



SERVICES LOCATED ONLY WHERE VISIBLE. 2.

3. THE BOUNDARIES AND UNDERGROUND SERVICES SHOWN ARE APPROXIMATE ONLY. FURTHER SURVEY WILL BE REQUIRED IF CONSTRUCTION IS TO TAKE PLACE ON OR ADJACENT TO THE BOUNDARIES.



UNIT 9 103 GLENWOOD DRIVE, THORNTON NSW 2322 Phone: 02 4964 4886



-s -

ADJACENT BOUNDARY

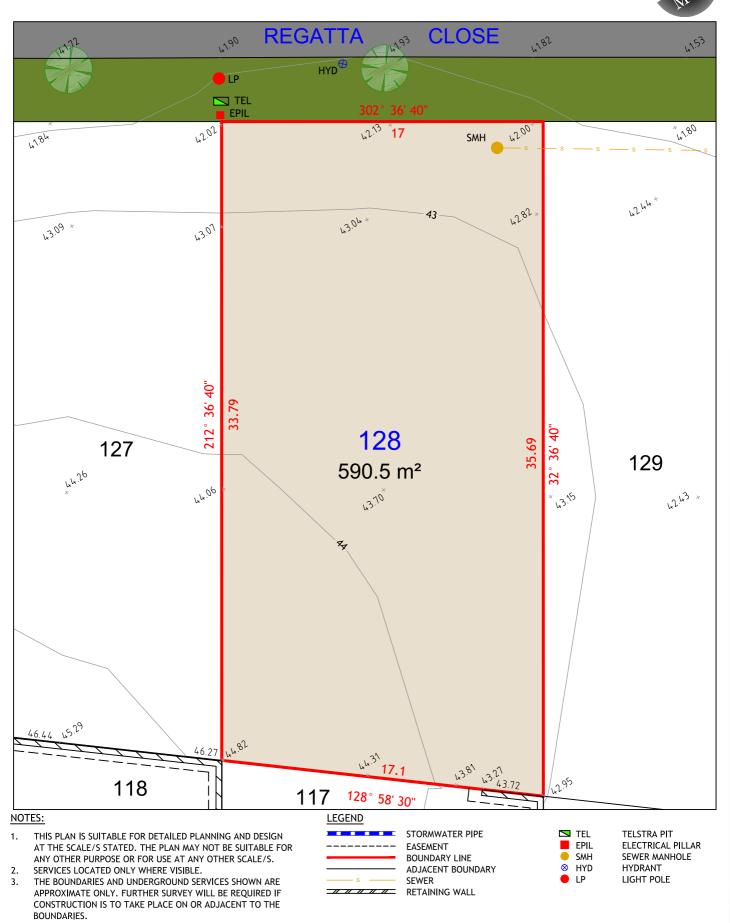
SEWER _____ RETAINING WALL

AHD 01/08/2015 1:200 A4

LP



LIGHT POLE



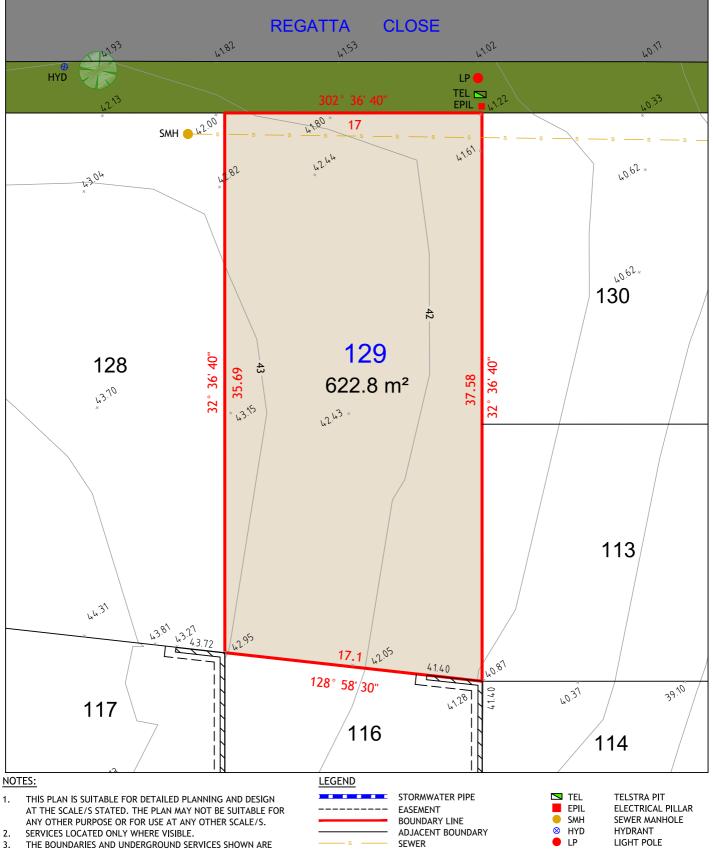


UNIT 9 103 GLENWOOD DRIVE, THORNTON NSW 2322 Phone: 02 4964 4886



13044-Sales AHD 01/08/2015 1:200 A4 Ct No 3044 ving No Revision 1 1





THE BOUNDARIES AND UNDERGROUND SERVICES SHOWN ARE APPROXIMATE ONLY. FURTHER SURVEY WILL BE REQUIRED IF CONSTRUCTION IS TO TAKE PLACE ON OR ADJACENT TO THE BOUNDARIES.



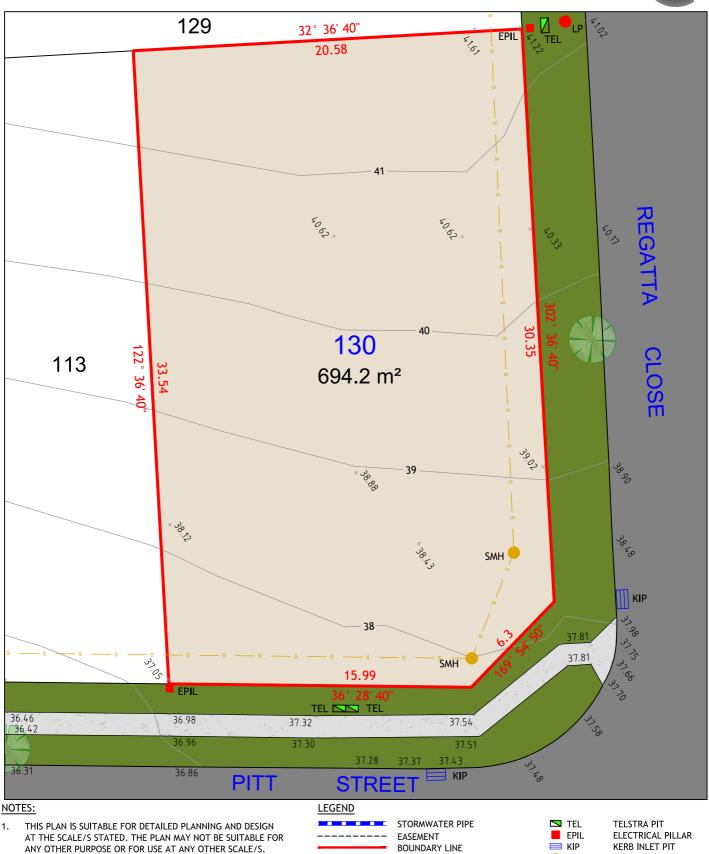
UNIT 9 103 GLENWOOD DRIVE, THORNTON NSW 2322 Phone: 02 4964 4886



RETAINING WALL

AHD 01/08/2015 1:200 A4 Datum: Date:





SERVICES LOCATED ONLY WHERE VISIBLE.

 THE BOUNDARIES AND UNDERGROUND SERVICES SHOWN ARE APPROXIMATE ONLY. FURTHER SURVEY WILL BE REQUIRED IF CONSTRUCTION IS TO TAKE PLACE ON OR ADJACENT TO THE BOUNDARIES.



UNIT 9 103 GLENWOOD DRIVE, THORNTON NSW 2322 Phone: 02 4964 4886



- s -

f: 13044-Sales : AHD 01/08/2015 1:200 A4

ADJACENT BOUNDARY

RETAINING WALL

SEWER

SMH

⊗ HYD

۲

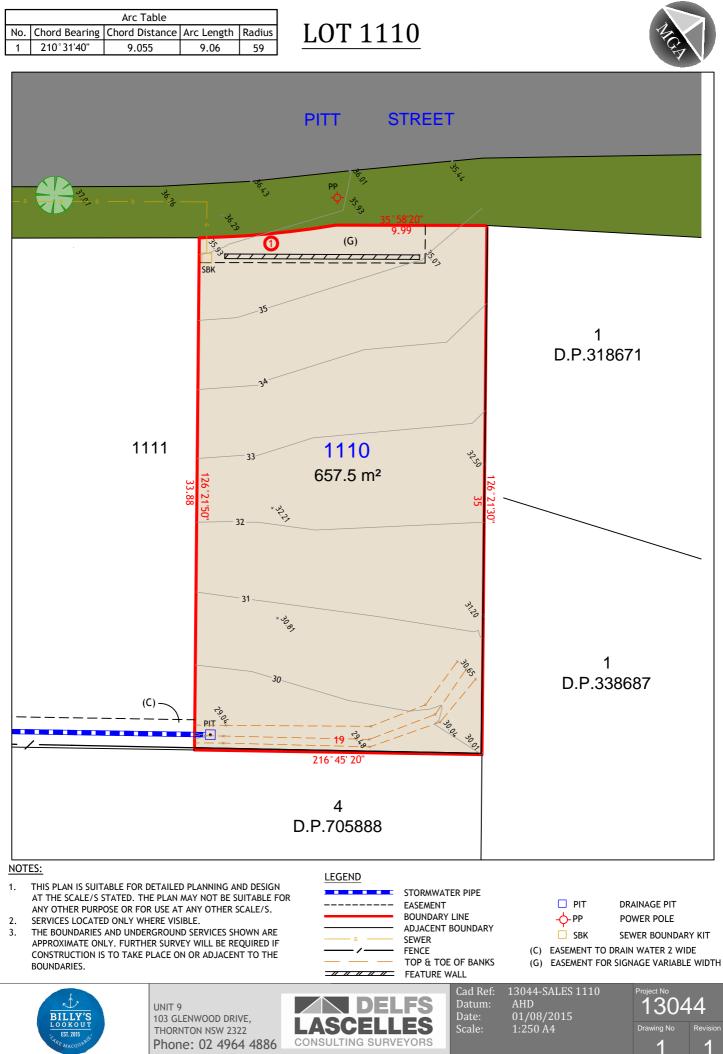
LP

TELSTRA PIT ELECTRICAL PILLAR KERB INLET PIT SEWER MANHOLE HYDRANT LIGHT POLE

3044

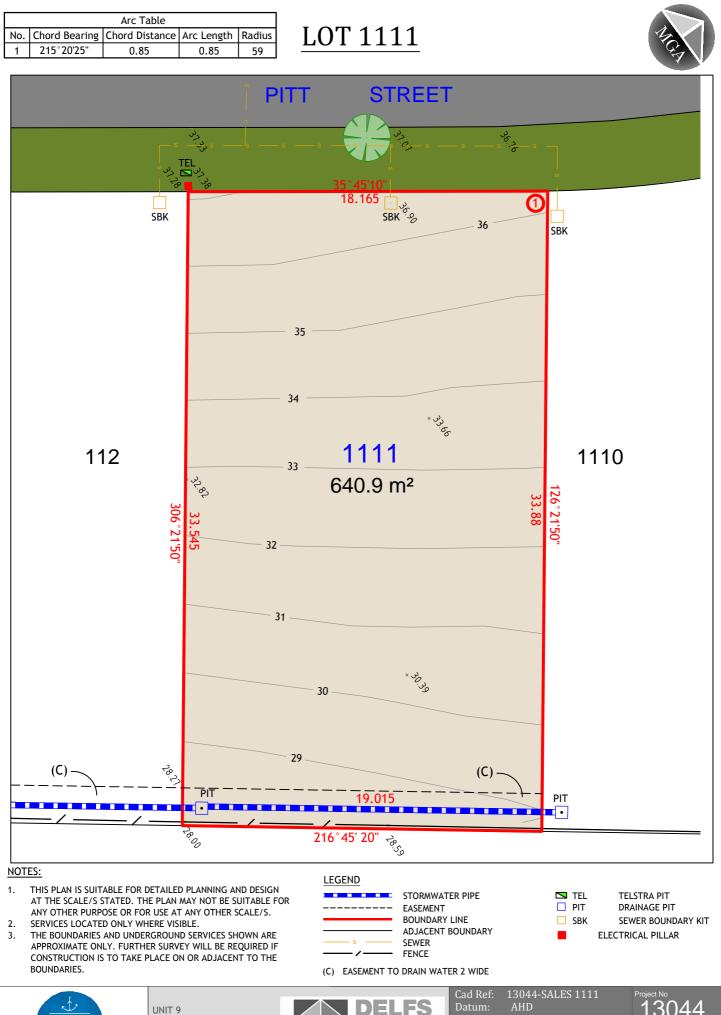
1

Revisior



Phone: 02 4964 4886

CONSULTING SURVEYORS



LY'S LZY'S LZUS LZUS ACCUMME

UNIT 9 103 GLENWOOD DRIVE, THORNTON NSW 2322 Phone: 02 4964 4886 um: AHD e: 01/08/2015 le: 1:200 A4

3/2015 A4

