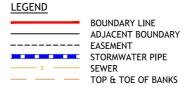




NOTES:

- THIS PLAN IS SUITABLE FOR DETAILED PLANNING AND DESIGN AT THE SCALE/S STATED. THE PLAN MAY NOT BE SUITABLE FOR ANY OTHER PURPOSE OR FOR USE AT ANY OTHER SCALE/S.
- 2. SERVICES LOCATED ONLY WHERE VISIBLE.
- THE BOUNDARIES AND UNDERGROUND SERVICES SHOWN ARE APPROXIMATE ONLY. FURTHER SURVEY WILL BE REQUIRED IF CONSTRUCTION IS TO TAKE PLACE ON OR ADJACENT TO THE BOUNDARIES.



TEL
EPIL
SMH
LP
KIP
PIT

TELSTRA / NBN PIT ELECTRICAL PILLAR SEWER MANHOLE LIGHT POLE KERB INLET PIT DRAINAGE PIT

(BA) EASEMENT TO DRAIN WATER 2 WIDE



26 BALOOK DRIVE, BERESFIELD NSW 2322 Phone: 02 4964 4886

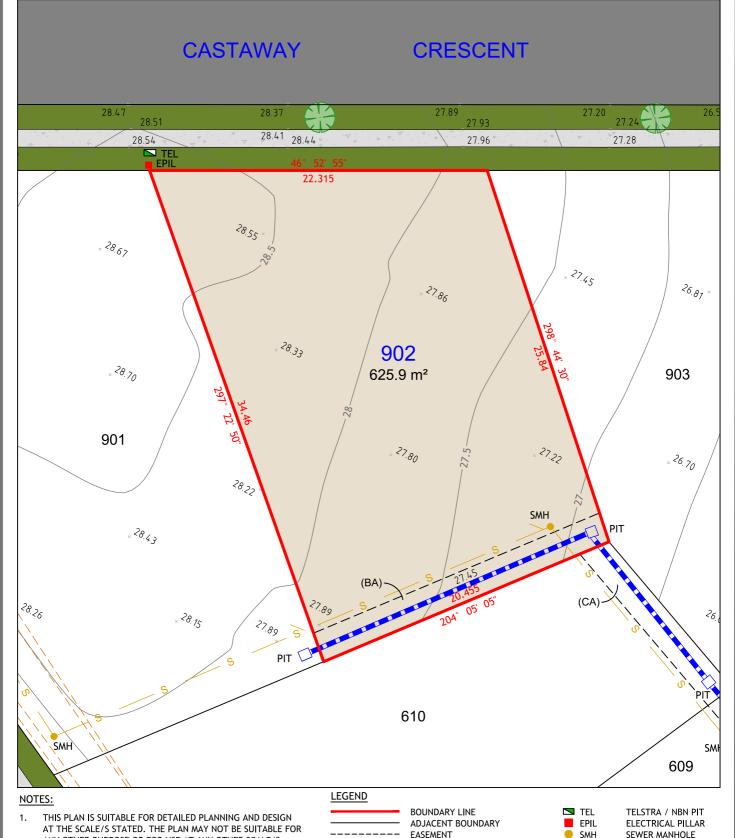


Cad Ref: 17057-DET SALI Datum: AHD Date: 14/11/17 Scale: 1:250 A4

17057

1







BOUNDARIES.

26 BALOOK DRIVE, BERESFIELD NSW 2322 Phone: 02 4964 4886

ANY OTHER PURPOSE OR FOR USE AT ANY OTHER SCALE/S.

THE BOUNDARIES AND UNDERGROUND SERVICES SHOWN ARE

APPROXIMATE ONLY. FURTHER SURVEY WILL BE REQUIRED IF

CONSTRUCTION IS TO TAKE PLACE ON OR ADJACENT TO THE

SERVICES LOCATED ONLY WHERE VISIBLE.



AHD 14/11/17 1:250 A4 Datum: Date:

☐ PIT

STORMWATER PIPE

TOP & TOE OF BANKS

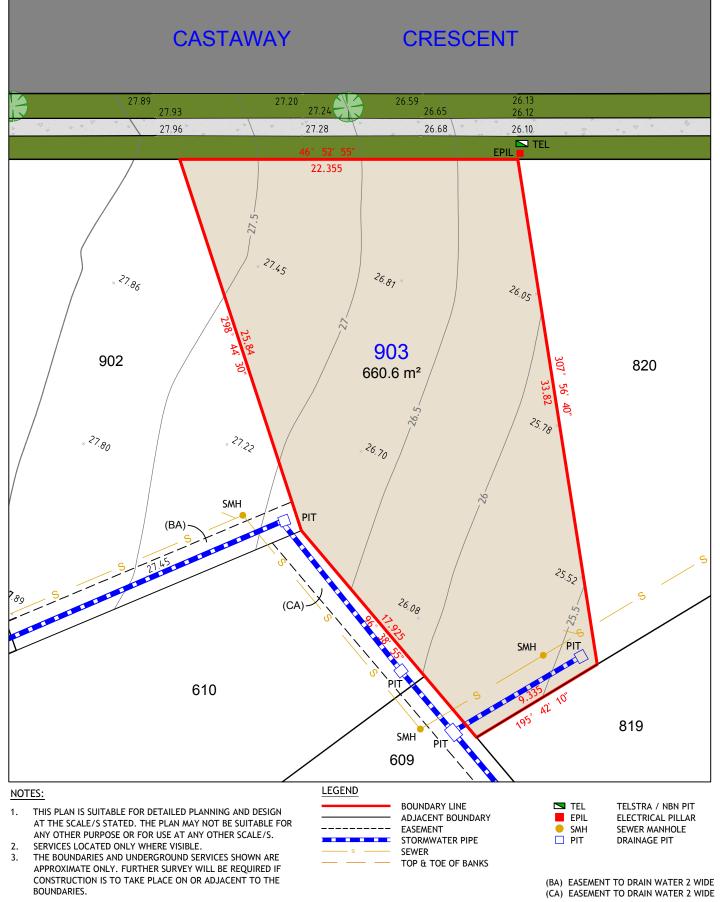
SEWER

7057

DRAINAGE PIT

(BA) EASEMENT TO DRAIN WATER 2 WIDE (CA) EASEMENT TO DRAIN WATER 2 WIDE





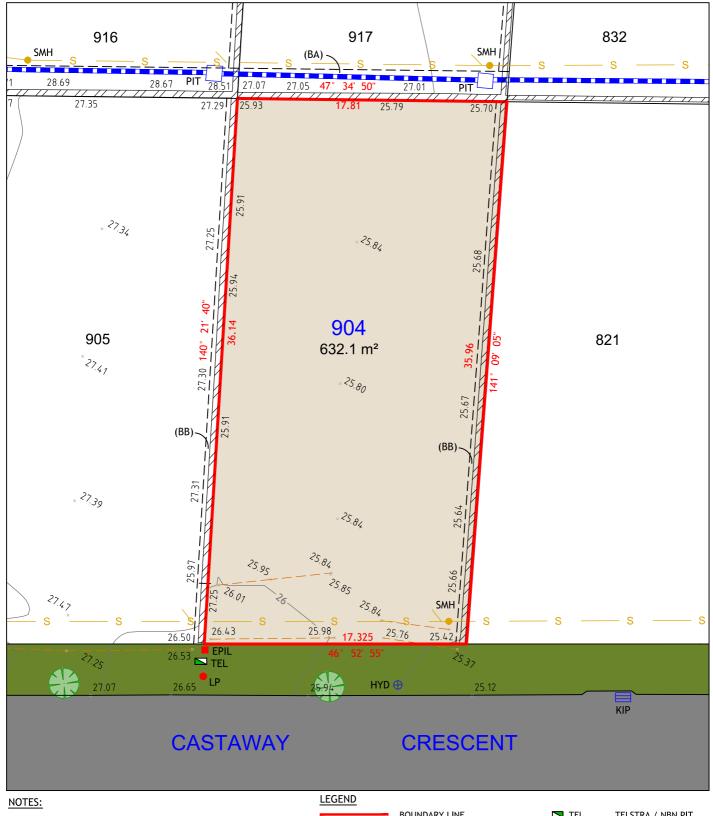


UNIT 7A 26 BALOOK DRIVE, BERESFIELD NSW 2322 Phone: 02 4964 4886



17057-DET SALES AHD 14/11/17 1:250 A4





- THIS PLAN IS SUITABLE FOR DETAILED PLANNING AND DESIGN AT THE SCALE/S STATED. THE PLAN MAY NOT BE SUITABLE FOR ANY OTHER PURPOSE OR FOR USE AT ANY OTHER SCALE/S.
- 2. SERVICES LOCATED ONLY WHERE VISIBLE.
- THE BOUNDARIES AND UNDERGROUND SERVICES SHOWN ARE APPROXIMATE ONLY. FURTHER SURVEY WILL BE REQUIRED IF CONSTRUCTION IS TO TAKE PLACE ON OR ADJACENT TO THE BOUNDARIES.



BOUNDARY LINE
ADJACENT BOUNDARY
EASEMENT
STORMWATER PIPE
SEWER
TOP & TOE OF BANKS
RETAINING WALL

TEL TELSTRA / NBN PIT

EPIL ELECTRICAL PILLAR

SMH SEWER MANHOLE

LP LIGHT POLE

KIP KERB INLET PIT

PIT DRAINAGE PIT

HYDRANT

SEMENT TO DRAIN WATER 2 WIDE

(BA) EASEMENT TO DRAIN WATER 2 WIDE
(BB) RESTRICTION ON THE USE OF LAND 0.7 WIDE



26 BALOOK DRIVE, BERESFIELD NSW 2322 Phone: 02 4964 4886



 Cad Ref:
 17057-DET SALES

 Datum:
 AHD

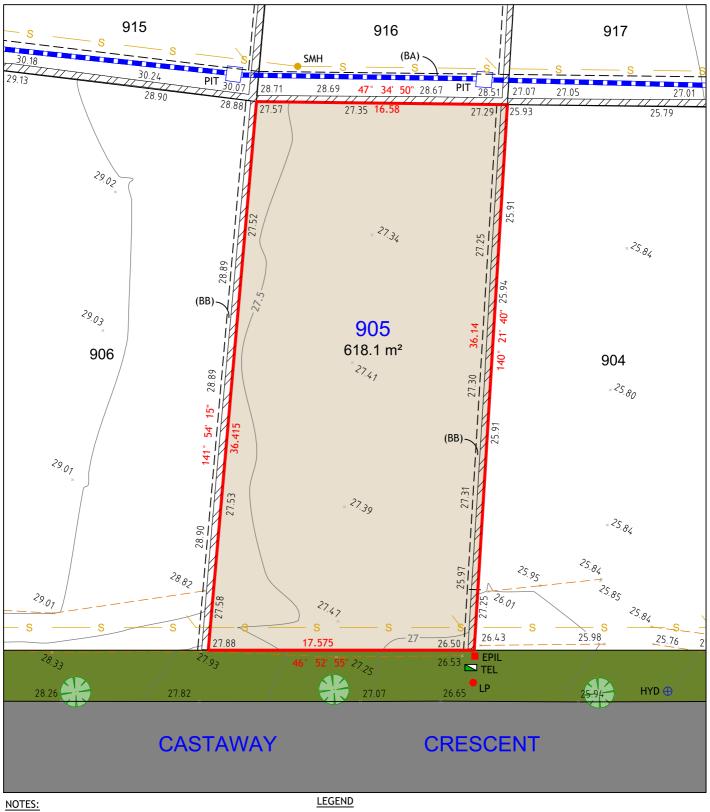
 Date:
 14/11/17

 Scale:
 1:250 A4

17057

1





- THIS PLAN IS SUITABLE FOR DETAILED PLANNING AND DESIGN AT THE SCALE/S STATED. THE PLAN MAY NOT BE SUITABLE FOR ANY OTHER PURPOSE OR FOR USE AT ANY OTHER SCALE/S.
- 2. SERVICES LOCATED ONLY WHERE VISIBLE.
- THE BOUNDARIES AND UNDERGROUND SERVICES SHOWN ARE APPROXIMATE ONLY. FURTHER SURVEY WILL BE REQUIRED IF CONSTRUCTION IS TO TAKE PLACE ON OR ADJACENT TO THE BOUNDARIES.

BOUNDARY LINE
ADJACENT BOUNDARY
EASEMENT
STORMWATER PIPE
SEWER
TOP & TOE OF BANKS
RETAINING WALL

TEL TELS

EPIL ELEC

SMH SEW

LP LIGH

PIT DRAI

HYD HYD

TELSTRA / NBN PIT ELECTRICAL PILLAR SEWER MANHOLE LIGHT POLE DRAINAGE PIT HYDRANT

(BA) EASEMENT TO DRAIN WATER 2 WIDE (BB) RESTRICTION ON THE USE OF LAND 0.7 WIDE



26 BALOOK DRIVE, BERESFIELD NSW 2322 Phone: 02 4964 4886



 Cad Ref:
 17057-DET SALE

 Datum:
 AHD

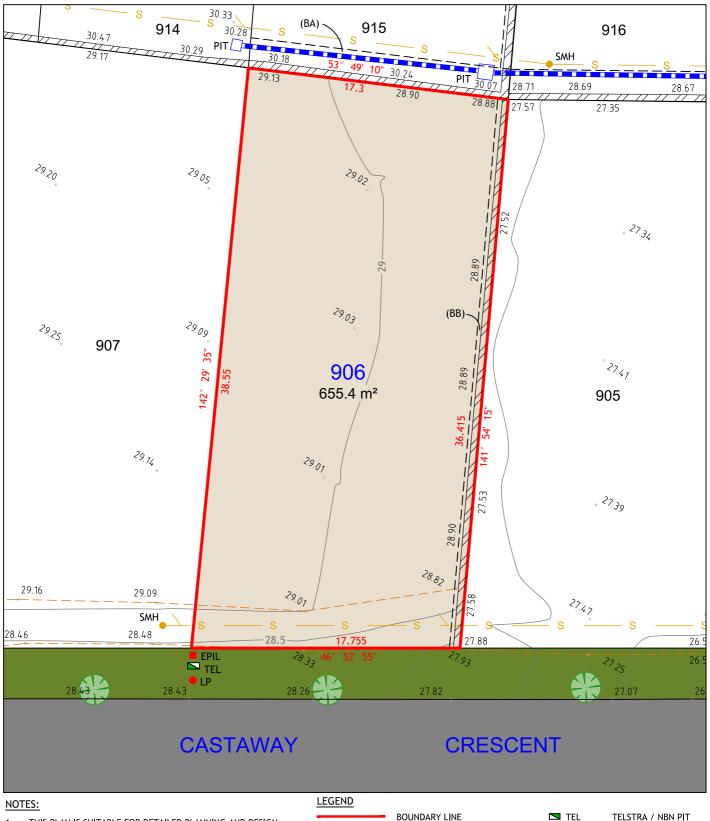
 Date:
 14/11/17

 Scale:
 1:250 A4

17057

Orawing No





- THIS PLAN IS SUITABLE FOR DETAILED PLANNING AND DESIGN AT THE SCALE/S STATED. THE PLAN MAY NOT BE SUITABLE FOR ANY OTHER PURPOSE OR FOR USE AT ANY OTHER SCALE/S.
- 2. SERVICES LOCATED ONLY WHERE VISIBLE.
- THE BOUNDARIES AND UNDERGROUND SERVICES SHOWN ARE APPROXIMATE ONLY. FURTHER SURVEY WILL BE REQUIRED IF CONSTRUCTION IS TO TAKE PLACE ON OR ADJACENT TO THE BOUNDARIES.

BOUNDARY LINE ADJACENT BOUNDARY EASEMENT STORMWATER PIPE SEWER TOP & TOE OF BANKS RETAINING WALL

TEL
EPIL
SMH
LP
PIT

TELSTRA / NBN PIT ELECTRICAL PILLAR SEWER MANHOLE LIGHT POLE DRAINAGE PIT

(BA) EASEMENT TO DRAIN WATER 2 WIDE (BB) RESTRICTION ON THE USE OF LAND 0.7 WIDE



26 BALOOK DRIVE, BERESFIELD NSW 2322 Phone: 02 4964 4886



 Cad Ref:
 17057-DET SALE

 Datum:
 AHD

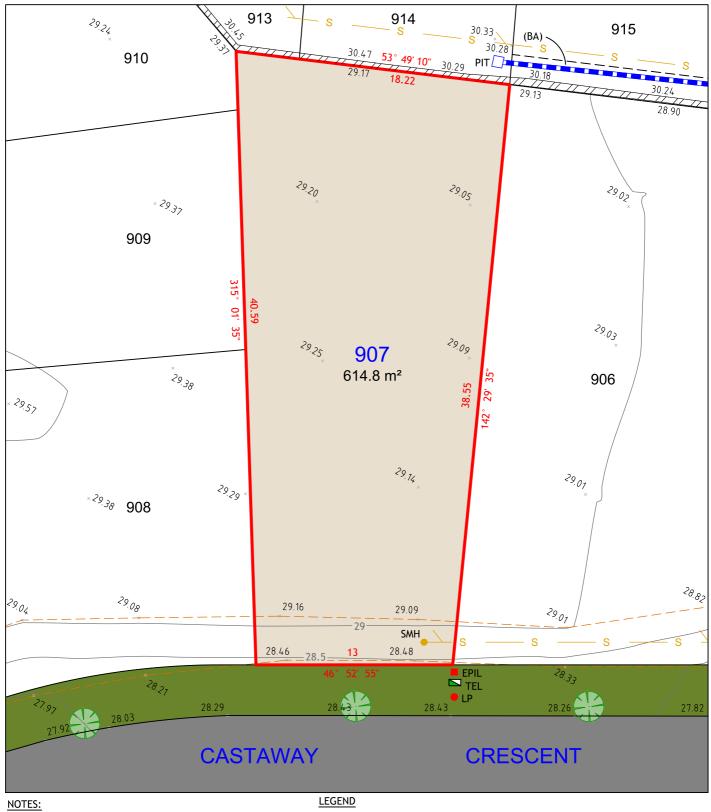
 Date:
 14/11/17

 Scale:
 1:250 A4

17057

1





- THIS PLAN IS SUITABLE FOR DETAILED PLANNING AND DESIGN AT THE SCALE/S STATED. THE PLAN MAY NOT BE SUITABLE FOR ANY OTHER PURPOSE OR FOR USE AT ANY OTHER SCALE/S.
- 2. SERVICES LOCATED ONLY WHERE VISIBLE.
- THE BOUNDARIES AND UNDERGROUND SERVICES SHOWN ARE APPROXIMATE ONLY. FURTHER SURVEY WILL BE REQUIRED IF CONSTRUCTION IS TO TAKE PLACE ON OR ADJACENT TO THE BOUNDARIES.

BOUNDARY LINE ADJACENT BOUNDARY EASEMENT STORMWATER PIPE SEWER TOP & TOE OF BANKS RETAINING WALL

TEL TELS

EPIL ELEC

SMH SEWE

LP LIGH

PIT DRAII

TELSTRA / NBN PIT ELECTRICAL PILLAR SEWER MANHOLE LIGHT POLE DRAINAGE PIT

(BA) EASEMENT TO DRAIN WATER 2 WIDE



26 BALOOK DRIVE, BERESFIELD NSW 2322 Phone: 02 4964 4886



 Cad Ref:
 17057-DET SALE

 Datum:
 AHD

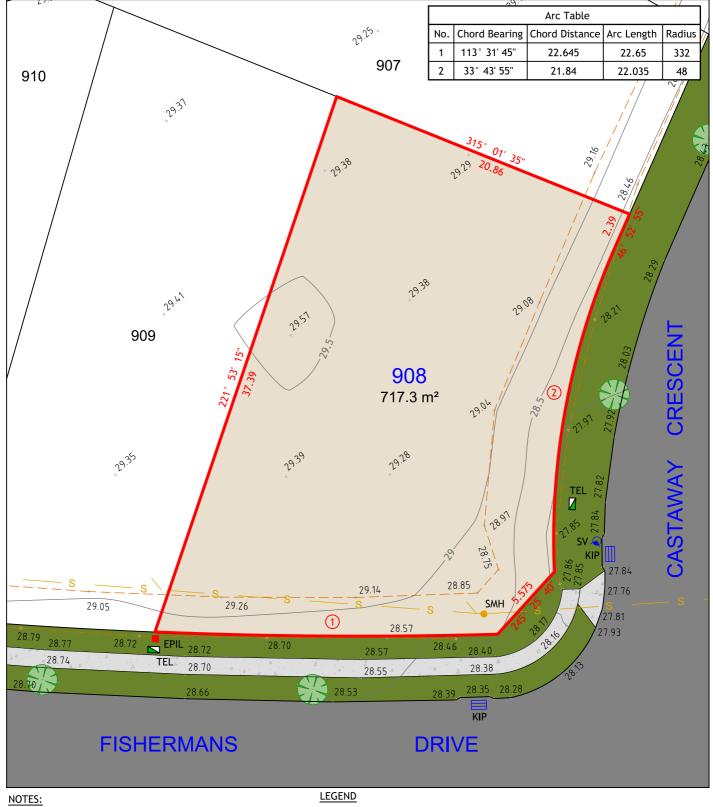
 Date:
 14/11/17

 Scale:
 1:250 A4

17057

Orawing No





- THIS PLAN IS SUITABLE FOR DETAILED PLANNING AND DESIGN AT THE SCALE/S STATED. THE PLAN MAY NOT BE SUITABLE FOR ANY OTHER PURPOSE OR FOR USE AT ANY OTHER SCALE/S.
- 2. SERVICES LOCATED ONLY WHERE VISIBLE.
- THE BOUNDARIES AND UNDERGROUND SERVICES SHOWN ARE APPROXIMATE ONLY. FURTHER SURVEY WILL BE REQUIRED IF CONSTRUCTION IS TO TAKE PLACE ON OR ADJACENT TO THE BOUNDARIES.



TEL
EPIL
SMH
KIP
SV

TELSTRA / NBN PIT ELECTRICAL PILLAR SEWER MANHOLE KERB INLET PIT STOP VALVE



26 BALOOK DRIVE, BERESFIELD NSW 2322 Phone: 02 4964 4886

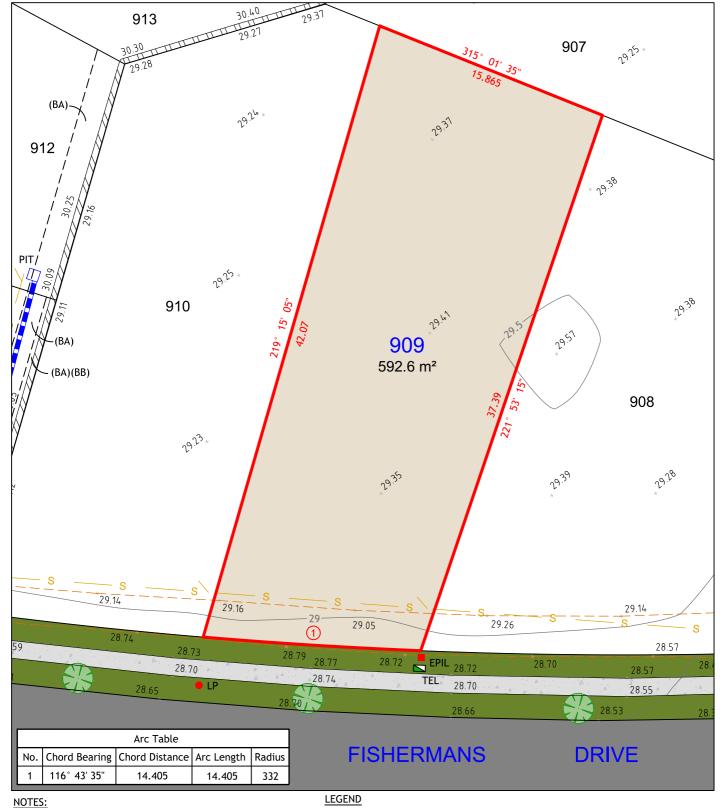


Cad Ref: 17057-DET SALI Datum: AHD Date: 14/11/17 Scale: 1:250 A4

17057

Orawing No





- THIS PLAN IS SUITABLE FOR DETAILED PLANNING AND DESIGN AT THE SCALE/S STATED. THE PLAN MAY NOT BE SUITABLE FOR ANY OTHER PURPOSE OR FOR USE AT ANY OTHER SCALE/S.
- 2. SERVICES LOCATED ONLY WHERE VISIBLE.
- THE BOUNDARIES AND UNDERGROUND SERVICES SHOWN ARE APPROXIMATE ONLY. FURTHER SURVEY WILL BE REQUIRED IF CONSTRUCTION IS TO TAKE PLACE ON OR ADJACENT TO THE BOUNDARIES.

____s

BOUNDARY LINE
ADJACENT BOUNDARY
EASEMENT
STORMWATER PIPE
SEWER
TOP & TOE OF BANKS
RETAINING WALL

TEL
EPIL
SMH
LP
PIT

TELSTRA / NBN PIT ELECTRICAL PILLAR SEWER MANHOLE LIGHT POLE DRAINAGE PIT

(BA) EASEMENT TO DRAIN WATER 2 WIDE (BB) RESTRICTION ON THE USE OF LAND 0.7 WIDE



26 BALOOK DRIVE, BERESFIELD NSW 2322 Phone: 02 4964 4886



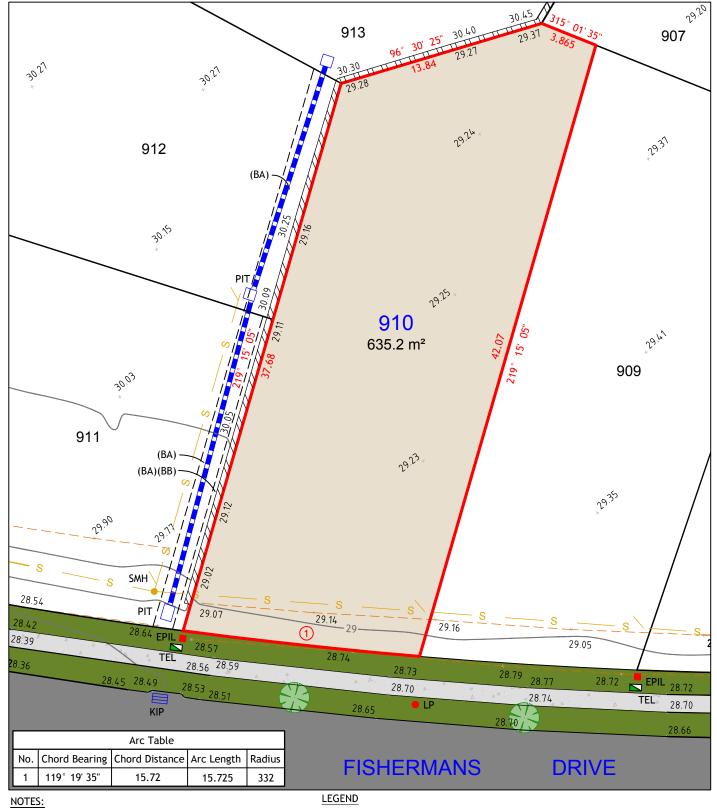
Cad Ref: 17057-DET SALE
Datum: AHD
Date: 14/11/17
Scale: 1:250 A4

17057

rawing No

Revisio





- THIS PLAN IS SUITABLE FOR DETAILED PLANNING AND DESIGN AT THE SCALE/S STATED. THE PLAN MAY NOT BE SUITABLE FOR ANY OTHER PURPOSE OR FOR USE AT ANY OTHER SCALE/S.
- 2. SERVICES LOCATED ONLY WHERE VISIBLE.
- THE BOUNDARIES AND UNDERGROUND SERVICES SHOWN ARE APPROXIMATE ONLY. FURTHER SURVEY WILL BE REQUIRED IF CONSTRUCTION IS TO TAKE PLACE ON OR ADJACENT TO THE BOUNDARIES.

BOUNDARY LINE
ADJACENT BOUNDARY
EASEMENT
STORMWATER PIPE
SEWER
TOP & TOE OF BANKS

RETAINING WALL

TEL
EPIL
SMH
LP
KIP
PIT

TELSTRA / NBN PIT ELECTRICAL PILLAR SEWER MANHOLE LIGHT POLE KERB INLET PIT DRAINAGE PIT

(BA) EASEMENT TO DRAIN WATER 2 WIDE (BB) RESTRICTION ON THE USE OF LAND 0.7 WIDE



UNIT 7A
26 BALOOK DRIVE,
BERESFIELD NSW 2322
Phone: 02 4964 4886

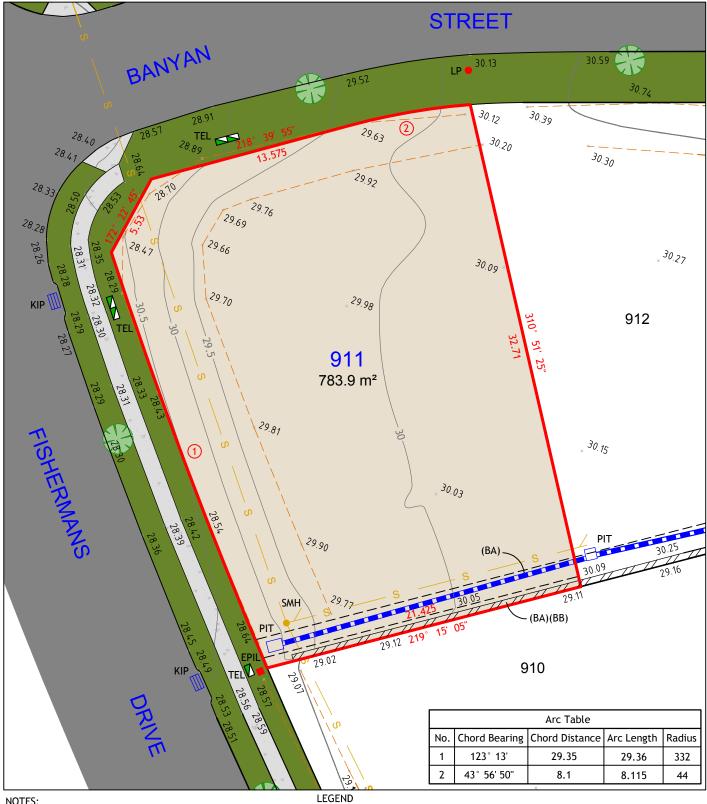


ad Ref: 17057-DET SALI Patum: AHD Pate: 14/11/17 cale: 1:250 A4

17057

rawing No





NOTES:

- THIS PLAN IS SUITABLE FOR DETAILED PLANNING AND DESIGN AT THE SCALE/S STATED. THE PLAN MAY NOT BE SUITABLE FOR ANY OTHER PURPOSE OR FOR USE AT ANY OTHER SCALE/S.
- SERVICES LOCATED ONLY WHERE VISIBLE.
- THE BOUNDARIES AND UNDERGROUND SERVICES SHOWN ARE APPROXIMATE ONLY. FURTHER SURVEY WILL BE REQUIRED IF CONSTRUCTION IS TO TAKE PLACE ON OR ADJACENT TO THE BOUNDARIES.



BOUNDARY LINE ADJACENT BOUNDARY EASEMENT STORMWATER PIPE **SEWER** TOP & TOE OF BANKS RETAINING WALL

TELSTRA / NBN PIT **▼** TEL **EPIL** ELECTRICAL PILLAR SMH SEWER MANHOLE LP LIGHT POLE
 ■ KIP
 KERB INLET PIT □ PIT DRAINAGE PIT

(BA) EASEMENT TO DRAIN WATER 2 WIDE (BB) RESTRICTION ON THE USE OF LAND 0.7 WIDE

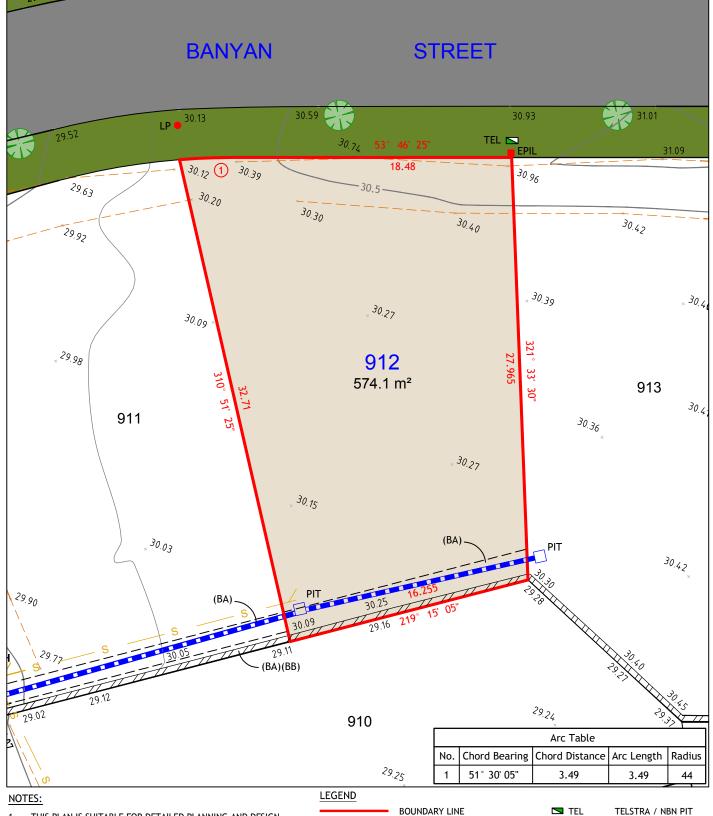


UNIT 7A 26 BALOOK DRIVE, BERESFIELD NSW 2322 Phone: 02 4964 4886



AHD 14/11/17 1:250 A4

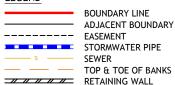




 THIS PLAN IS SUITABLE FOR DETAILED PLANNING AND DESIGN AT THE SCALE/S STATED. THE PLAN MAY NOT BE SUITABLE FOR ANY OTHER PURPOSE OR FOR USE AT ANY OTHER SCALE/S.

2. SERVICES LOCATED ONLY WHERE VISIBLE.

 THE BOUNDARIES AND UNDERGROUND SERVICES SHOWN ARE APPROXIMATE ONLY. FURTHER SURVEY WILL BE REQUIRED IF CONSTRUCTION IS TO TAKE PLACE ON OR ADJACENT TO THE BOUNDARIES.



TEL TELSTRA / NBN PIT

EPIL ELECTRICAL PILLAR

SMH SEWER MANHOLE

LP LIGHT POLE

PIT DRAINAGE PIT

(BA) EASEMENT TO DRAIN WATER 2 WIDE (BB) RESTRICTION ON THE USE OF LAND 0.7 WIDE



UNIT 7A 26 BALOOK DRIVE, BERESFIELD NSW 2322 Phone: 02 4964 4886

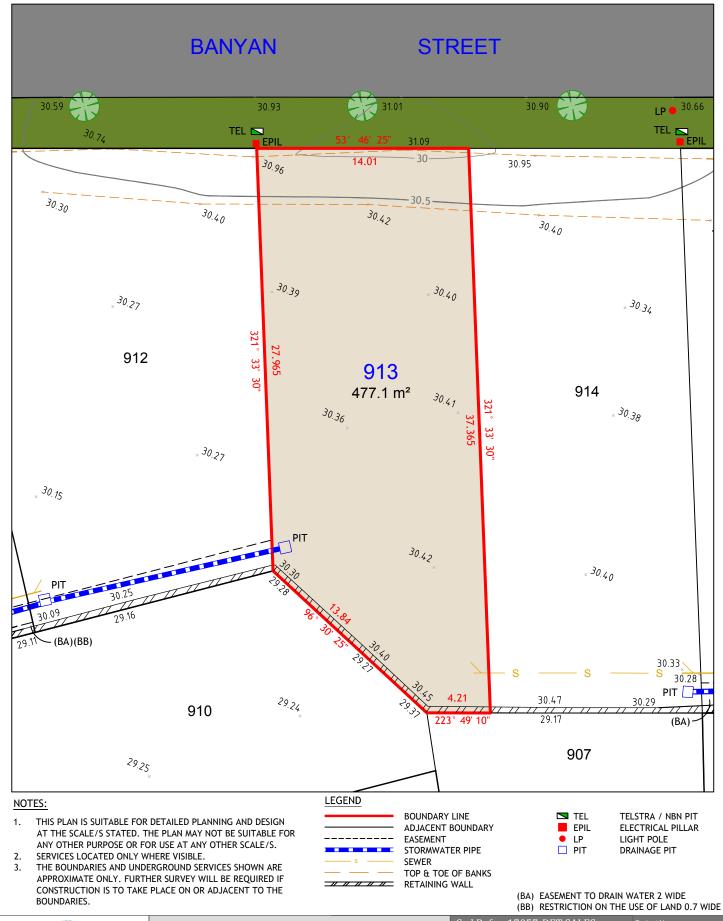


Ref: 17057-DET SALES m: AHD : 14/11/17 e: 1:250 A4

17057

ming No Revision







UNIT 7A 26 BALOOK DRIVE, BERESFIELD NSW 2322 Phone: 02 4964 4886

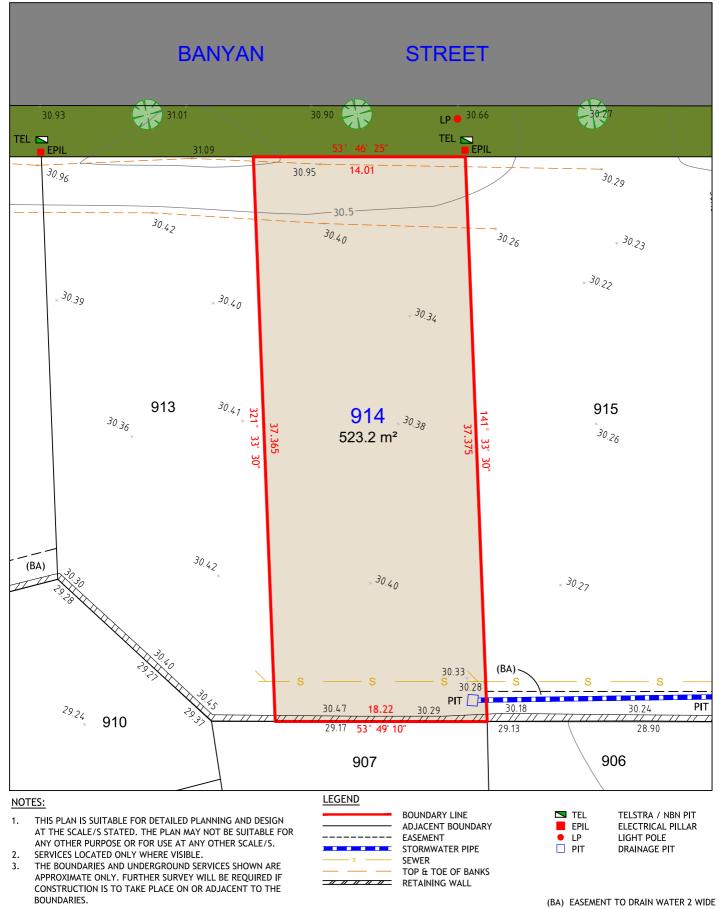


ef: 17057-DET SALES n: AHD 14/11/17 1:250 A4

17057

rawing No







UNIT 7A
26 BALOOK DRIVE,
BERESFIELD NSW 2322
Phone: 02 4964 4886

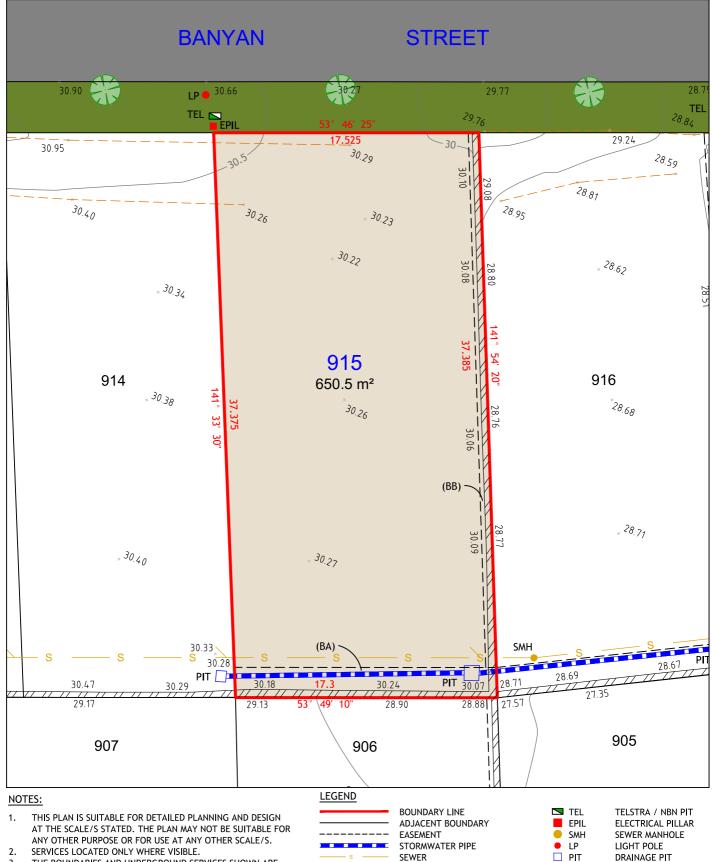


Cad Ref: 17057-DET Datum: AHD Date: 14/11/17 Scale: 1:250 A4

17057

awing No







BOUNDARIES.

SERVICES LOCATED ONLY WHERE VISIBLE.

THE BOUNDARIES AND UNDERGROUND SERVICES SHOWN ARE

APPROXIMATE ONLY. FURTHER SURVEY WILL BE REQUIRED IF

CONSTRUCTION IS TO TAKE PLACE ON OR ADJACENT TO THE

26 BALOOK DRIVE, BERESFIELD NSW 2322 Phone: 02 4964 4886



SEWER

TOP & TOE OF BANKS

RETAINING WALL

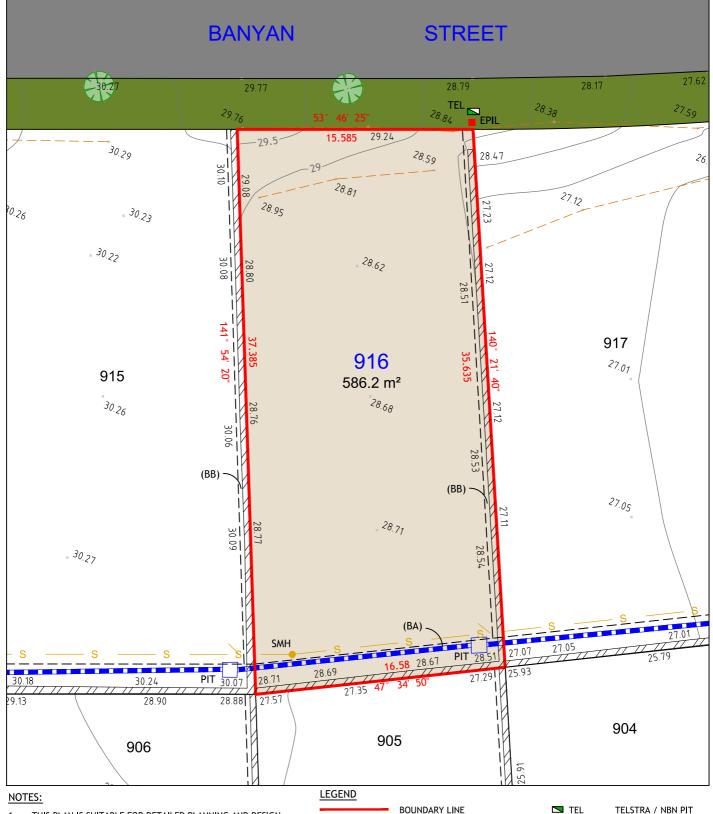
Datum: Date: AHD 14/11/17 1:250 A4 Scale:

057

DRAINAGE PIT

(BA) EASEMENT TO DRAIN WATER 2 WIDE (BB) RESTRICTION ON THE USE OF LAND 0.7 WIDE





- THIS PLAN IS SUITABLE FOR DETAILED PLANNING AND DESIGN AT THE SCALE/S STATED. THE PLAN MAY NOT BE SUITABLE FOR ANY OTHER PURPOSE OR FOR USE AT ANY OTHER SCALE/S.
- SERVICES LOCATED ONLY WHERE VISIBLE.
- THE BOUNDARIES AND UNDERGROUND SERVICES SHOWN ARE APPROXIMATE ONLY. FURTHER SURVEY WILL BE REQUIRED IF CONSTRUCTION IS TO TAKE PLACE ON OR ADJACENT TO THE BOUNDARIES.



BOUNDARY LINE ADJACENT BOUNDARY EASEMENT STORMWATER PIPE **SEWER** TOP & TOE OF BANKS RETAINING WALL

EPIL SMH ● LP

TELSTRA / NBN PIT ELECTRICAL PILLAR SEWER MANHOLE LIGHT POLE DRAINAGE PIT

(BA) EASEMENT TO DRAIN WATER 2 WIDE (BB) RESTRICTION ON THE USE OF LAND 0.7 WIDE

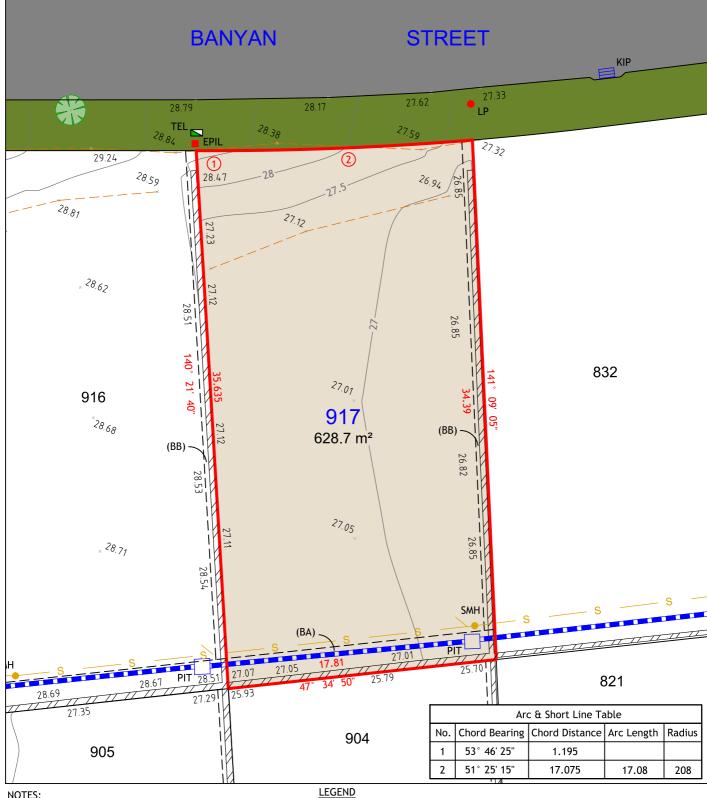


26 BALOOK DRIVE, BERESFIELD NSW 2322 Phone: 02 4964 4886



AHD 14/11/17 1:250 A4 Datum: Date:





NOTES:

- THIS PLAN IS SUITABLE FOR DETAILED PLANNING AND DESIGN AT THE SCALE/S STATED. THE PLAN MAY NOT BE SUITABLE FOR ANY OTHER PURPOSE OR FOR USE AT ANY OTHER SCALE/S.
- SERVICES LOCATED ONLY WHERE VISIBLE.
- THE BOUNDARIES AND UNDERGROUND SERVICES SHOWN ARE APPROXIMATE ONLY. FURTHER SURVEY WILL BE REQUIRED IF CONSTRUCTION IS TO TAKE PLACE ON OR ADJACENT TO THE BOUNDARIES.



BOUNDARY LINE ADJACENT BOUNDARY EASEMENT STORMWATER PIPE **SEWER** TOP & TOE OF BANKS RETAINING WALL

▼ TEL EPIL SMH LP **■** KIP ☐ PIT

TELSTRA / NBN PIT ELECTRICAL PILLAR SEWER MANHOLE LIGHT POLE KERB INLET PIT DRAINAGE PIT

(BA) EASEMENT TO DRAIN WATER 2 WIDE (BB) RESTRICTION ON THE USE OF LAND 0.7 WIDE

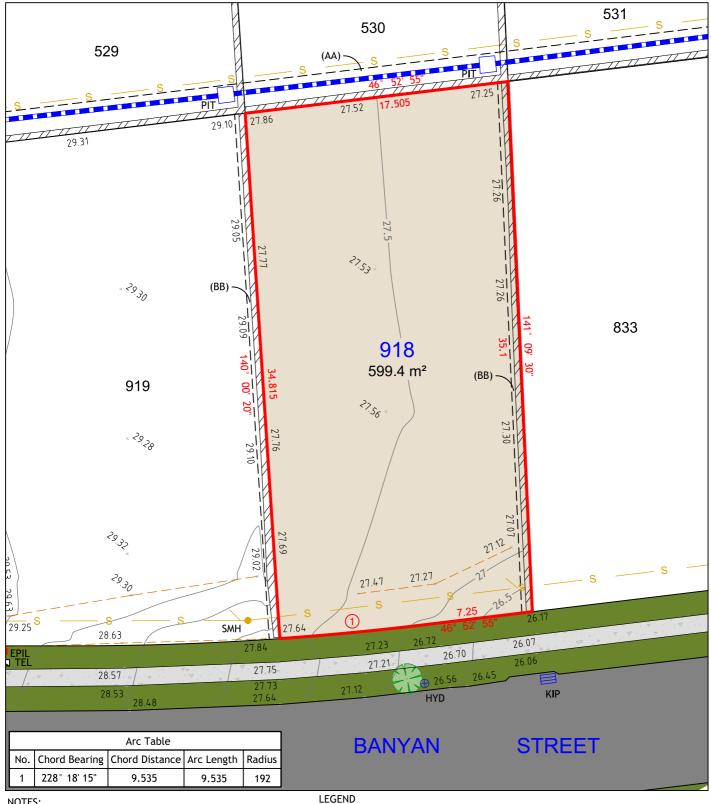


26 BALOOK DRIVE, BERESFIELD NSW 2322 Phone: 02 4964 4886









NOTES:

- THIS PLAN IS SUITABLE FOR DETAILED PLANNING AND DESIGN AT THE SCALE/S STATED. THE PLAN MAY NOT BE SUITABLE FOR ANY OTHER PURPOSE OR FOR USE AT ANY OTHER SCALE/S.
- SERVICES LOCATED ONLY WHERE VISIBLE.
- THE BOUNDARIES AND UNDERGROUND SERVICES SHOWN ARE APPROXIMATE ONLY. FURTHER SURVEY WILL BE REQUIRED IF CONSTRUCTION IS TO TAKE PLACE ON OR ADJACENT TO THE BOUNDARIES.



BOUNDARY LINE ADJACENT BOUNDARY EASEMENT STORMWATER PIPE **SEWER** TOP & TOE OF BANKS RETAINING WALL

▼ TEL EPIL SMH ■ KIP □ PIT

⊗ HYD

TELSTRA / NBN PIT ELECTRICAL PILLAR SEWER MANHOLE KERB INLET PIT DRAINAGE PIT **HYDRANT**

(AA) EASEMENT TO DRAIN WATER 2 WIDE (D.P.1234978) (BB) RESTRICTION ON THE USE OF LAND 0.7 WIDE

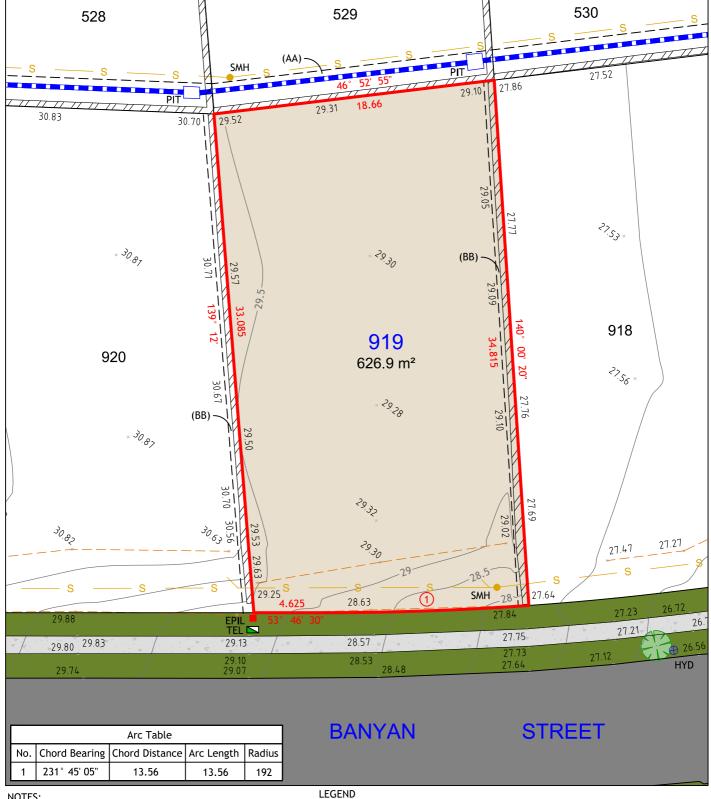


26 BALOOK DRIVE, BERESFIELD NSW 2322 Phone: 02 4964 4886



Datum: Date: AHD 14/11/17 1:250 A4





NOTES:

- THIS PLAN IS SUITABLE FOR DETAILED PLANNING AND DESIGN AT THE SCALE/S STATED. THE PLAN MAY NOT BE SUITABLE FOR ANY OTHER PURPOSE OR FOR USE AT ANY OTHER SCALE/S.
- SERVICES LOCATED ONLY WHERE VISIBLE.
- THE BOUNDARIES AND UNDERGROUND SERVICES SHOWN ARE APPROXIMATE ONLY. FURTHER SURVEY WILL BE REQUIRED IF CONSTRUCTION IS TO TAKE PLACE ON OR ADJACENT TO THE BOUNDARIES.

BOUNDARY LINE ADJACENT BOUNDARY EASEMENT STORMWATER PIPE **SEWER** TOP & TOE OF BANKS RETAINING WALL

▼ TEL EPIL SMH \Box PIT \otimes HYD

TELSTRA / NBN PIT ELECTRICAL PILLAR SEWER MANHOLE DRAINAGE PIT HYDRANT

(AA) EASEMENT TO DRAIN WATER 2 WIDE (D.P.1234978) (BB) RESTRICTION ON THE USE OF LAND 0.7 WIDE

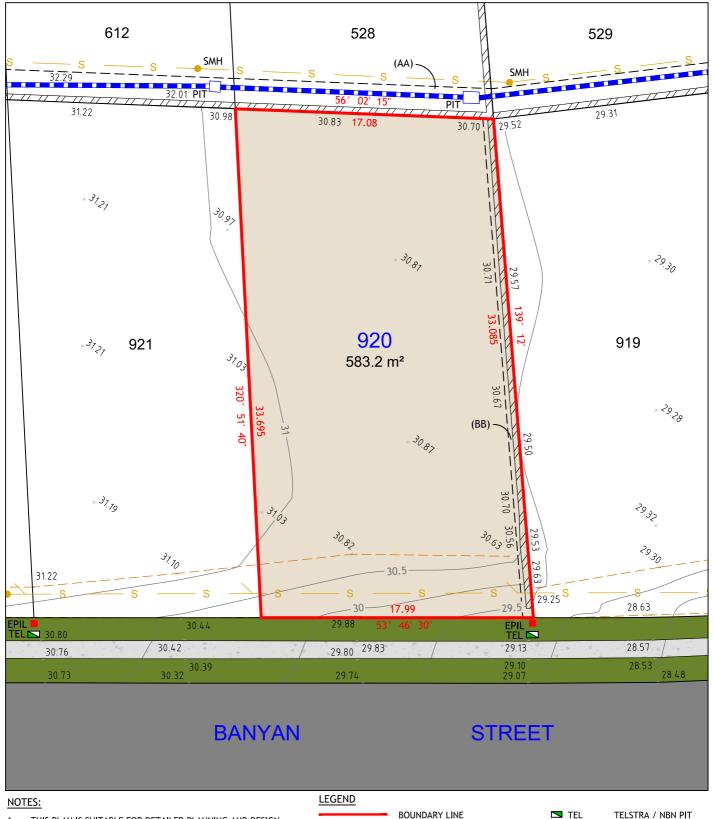


26 BALOOK DRIVE, BERESFIELD NSW 2322 Phone: 02 4964 4886



Datum: Date: AHD 14/11/17 1:250 A4





- THIS PLAN IS SUITABLE FOR DETAILED PLANNING AND DESIGN AT THE SCALE/S STATED. THE PLAN MAY NOT BE SUITABLE FOR ANY OTHER PURPOSE OR FOR USE AT ANY OTHER SCALE/S.
- 2. SERVICES LOCATED ONLY WHERE VISIBLE.
- THE BOUNDARIES AND UNDERGROUND SERVICES SHOWN ARE APPROXIMATE ONLY. FURTHER SURVEY WILL BE REQUIRED IF CONSTRUCTION IS TO TAKE PLACE ON OR ADJACENT TO THE BOUNDARIES.

LEGEND E

BOUNDARY LINE
ADJACENT BOUNDARY
EASEMENT
STORMWATER PIPE
SEWER
TOP & TOE OF BANKS
RETAINING WALL

TEL EPIL SMH

TELSTRA / NBN PIT ELECTRICAL PILLAR SEWER MANHOLE DRAINAGE PIT

(AA) EASEMENT TO DRAIN WATER 2 WIDE (D.P.1234978) (BB) RESTRICTION ON THE USE OF LAND 0.7 WIDE



26 BALOOK DRIVE, BERESFIELD NSW 2322 Phone: 02 4964 4886



 Cad Ref:
 17057-DET SALES

 Datum:
 AHD

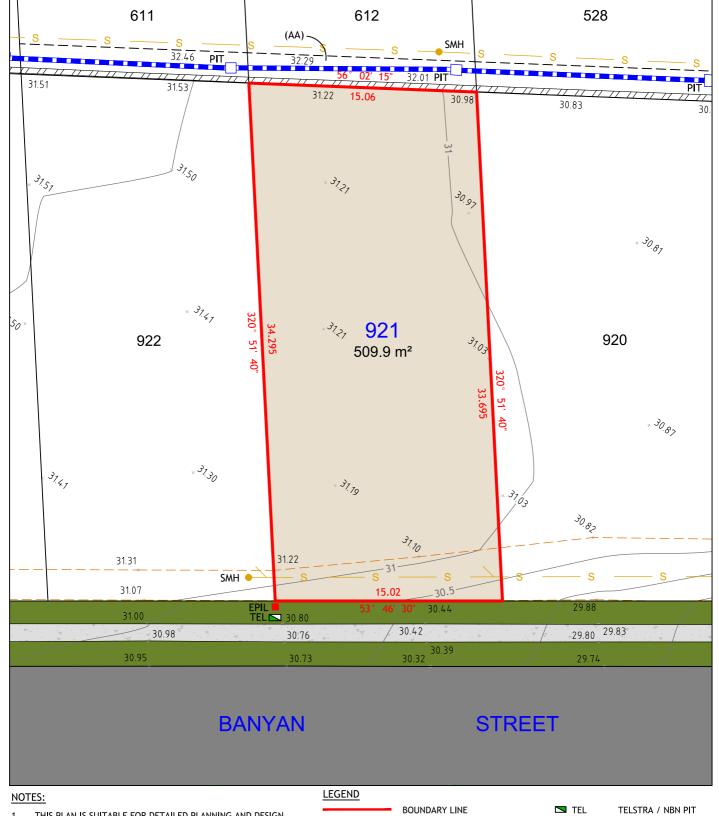
 Date:
 14/11/17

 Scale:
 1:250 A4

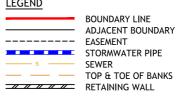
17057

rawing No





- THIS PLAN IS SUITABLE FOR DETAILED PLANNING AND DESIGN AT THE SCALE/S STATED. THE PLAN MAY NOT BE SUITABLE FOR ANY OTHER PURPOSE OR FOR USE AT ANY OTHER SCALE/S.
- 2. SERVICES LOCATED ONLY WHERE VISIBLE.
- THE BOUNDARIES AND UNDERGROUND SERVICES SHOWN ARE APPROXIMATE ONLY. FURTHER SURVEY WILL BE REQUIRED IF CONSTRUCTION IS TO TAKE PLACE ON OR ADJACENT TO THE BOUNDARIES.



TEL TELSTRA / NBN PIT
EPIL ELECTRICAL PILLAR
SMH SEWER MANHOLE
PIT DRAINAGE PIT

(AA) EASEMENT TO DRAIN WATER 2 WIDE (D.P.1234978)



UNIT 7A
26 BALOOK DRIVE,
BERESFIELD NSW 2322
Phone: 02 4964 4886

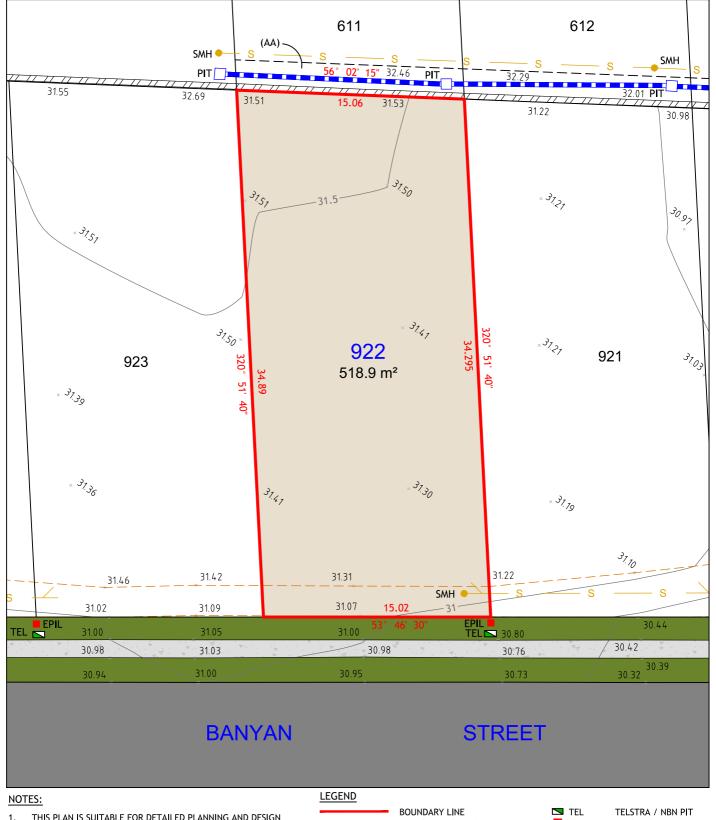


Cad Ref: 17057-DET SALES
Datum: AHD
Date: 14/11/17
Scale: 1:250 A4

Project No 17057
Drawing No Revision

awing No Revision





- THIS PLAN IS SUITABLE FOR DETAILED PLANNING AND DESIGN AT THE SCALE/S STATED. THE PLAN MAY NOT BE SUITABLE FOR ANY OTHER PURPOSE OR FOR USE AT ANY OTHER SCALE/S.
- 2. SERVICES LOCATED ONLY WHERE VISIBLE.
- THE BOUNDARIES AND UNDERGROUND SERVICES SHOWN ARE APPROXIMATE ONLY. FURTHER SURVEY WILL BE REQUIRED IF CONSTRUCTION IS TO TAKE PLACE ON OR ADJACENT TO THE BOUNDARIES.

BOUNDARY LINE ADJACENT BOUNDARY EASEMENT STORMWATER PIPE SEWER TOP & TOE OF BANKS RETAINING WALL

EPIL
SMH
PIT

TELSTRA / NBN PIT ELECTRICAL PILLAR SEWER MANHOLE DRAINAGE PIT

(AA) EASEMENT TO DRAIN WATER 2 WIDE (D.P.1234978)



26 BALOOK DRIVE, BERESFIELD NSW 2322 Phone: 02 4964 4886



 Cad Ref:
 17057-DET SALES

 Datum:
 AHD

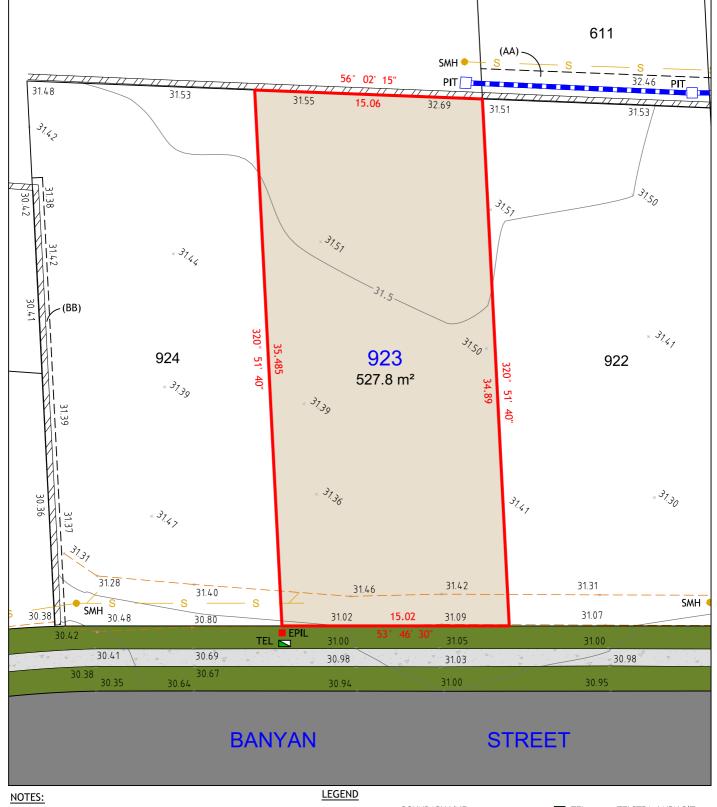
 Date:
 14/11/17

 Scale:
 1:250 A4

Project No 17057

rawing No Revisio





- THIS PLAN IS SUITABLE FOR DETAILED PLANNING AND DESIGN AT THE SCALE/S STATED. THE PLAN MAY NOT BE SUITABLE FOR ANY OTHER PURPOSE OR FOR USE AT ANY OTHER SCALE/S.
- SERVICES LOCATED ONLY WHERE VISIBLE.
- THE BOUNDARIES AND UNDERGROUND SERVICES SHOWN ARE APPROXIMATE ONLY. FURTHER SURVEY WILL BE REQUIRED IF CONSTRUCTION IS TO TAKE PLACE ON OR ADJACENT TO THE BOUNDARIES.

BOUNDARY LINE ADJACENT BOUNDARY EASEMENT STORMWATER PIPE **SEWER** TOP & TOE OF BANKS RETAINING WALL

▼ TEL EPIL SMH ☐ PIT

TELSTRA / NBN PIT ELECTRICAL PILLAR SEWER MANHOLE DRAINAGE PIT

(AA) EASEMENT TO DRAIN WATER 2 WIDE (D.P.1234978) (BB) RESTRICTION ON THE USE OF LAND 0.7 WIDE

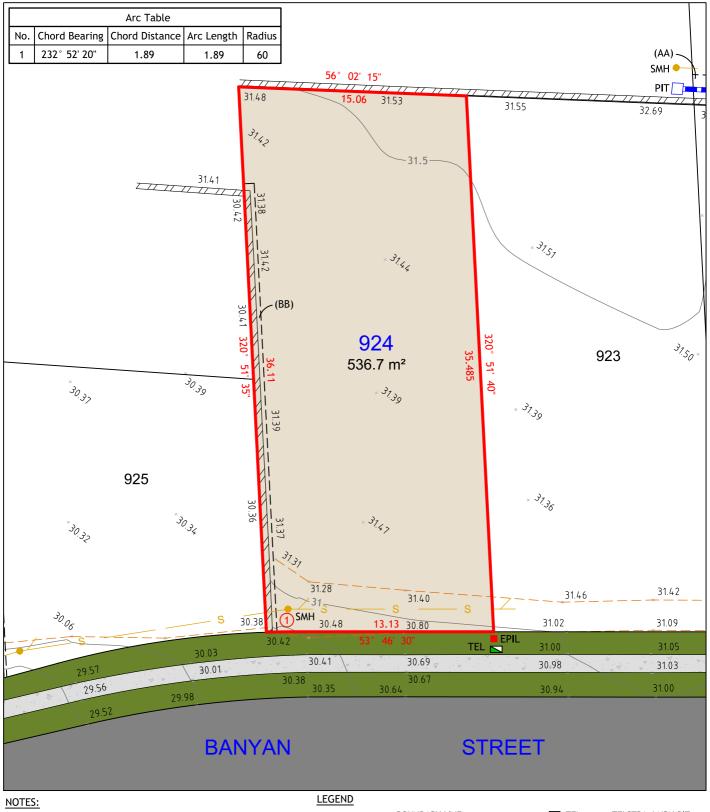


26 BALOOK DRIVE, BERESFIELD NSW 2322 Phone: 02 4964 4886



AHD 14/11/17 1:250 A4 Datum: Date:





- THIS PLAN IS SUITABLE FOR DETAILED PLANNING AND DESIGN AT THE SCALE/S STATED. THE PLAN MAY NOT BE SUITABLE FOR ANY OTHER PURPOSE OR FOR USE AT ANY OTHER SCALE/S.
- 2. SERVICES LOCATED ONLY WHERE VISIBLE.
- THE BOUNDARIES AND UNDERGROUND SERVICES SHOWN ARE APPROXIMATE ONLY. FURTHER SURVEY WILL BE REQUIRED IF CONSTRUCTION IS TO TAKE PLACE ON OR ADJACENT TO THE BOUNDARIES.



BOUNDARY LINE
ADJACENT BOUNDARY
EASEMENT
STORMWATER PIPE
SEWER
TOP & TOE OF BANKS
RETAINING WALL

TEL
EPIL
SMH
LP
KIP
PIT

TELSTRA / NBN PIT ELECTRICAL PILLAR SEWER MANHOLE LIGHT POLE KERB INLET PIT DRAINAGE PIT

(AA) EASEMENT TO DRAIN WATER 2 WIDE (D.P.1234978) (BB) RESTRICTION ON THE USE OF LAND 0.7 WIDE



UNIT 7A 26 BALOOK DRIVE, BERESFIELD NSW 2322 Phone: 02 4964 4886



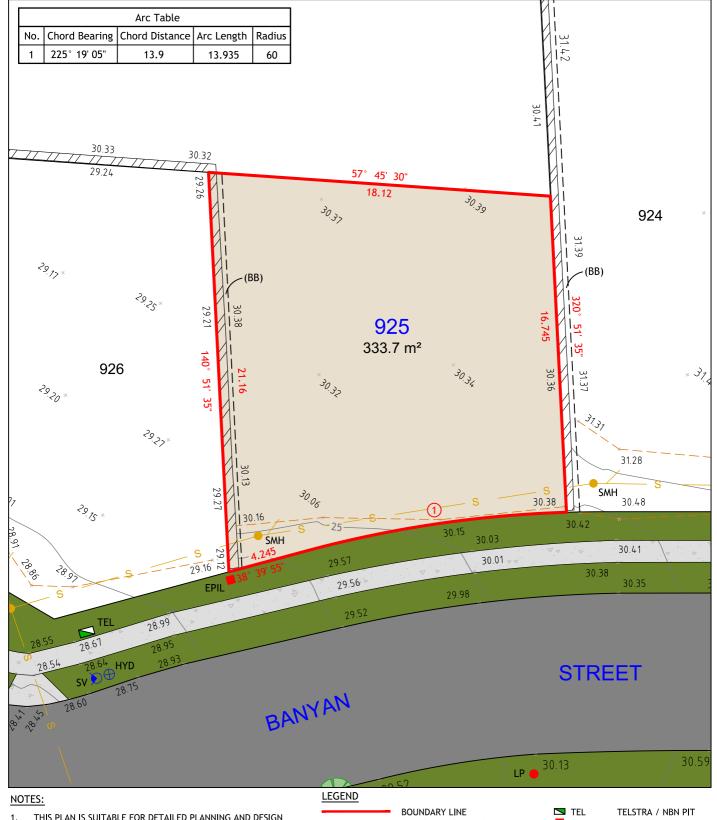
Cad Ref: 17057-DET SALES Datum: AHD Date: 14/11/17 Cale: 1:250 A4

17057

rawing No

No Revisio






THIS PLAN IS SUITABLE FOR DETAILED PLANNING AND DESIGN AT THE SCALE/S STATED. THE PLAN MAY NOT BE SUITABLE FOR ANY OTHER PURPOSE OR FOR USE AT ANY OTHER SCALE/S.

SERVICES LOCATED ONLY WHERE VISIBLE.

THE BOUNDARIES AND UNDERGROUND SERVICES SHOWN ARE APPROXIMATE ONLY. FURTHER SURVEY WILL BE REQUIRED IF CONSTRUCTION IS TO TAKE PLACE ON OR ADJACENT TO THE BOUNDARIES.



EPIL SMH LP \otimes HYD

Õ

SV

ELECTRICAL PILLAR SEWER MANHOLE LIGHT POLE **HYDRANT** STOP VALVE

(BB) RESTRICTION ON THE USE OF LAND 0.7 WIDE

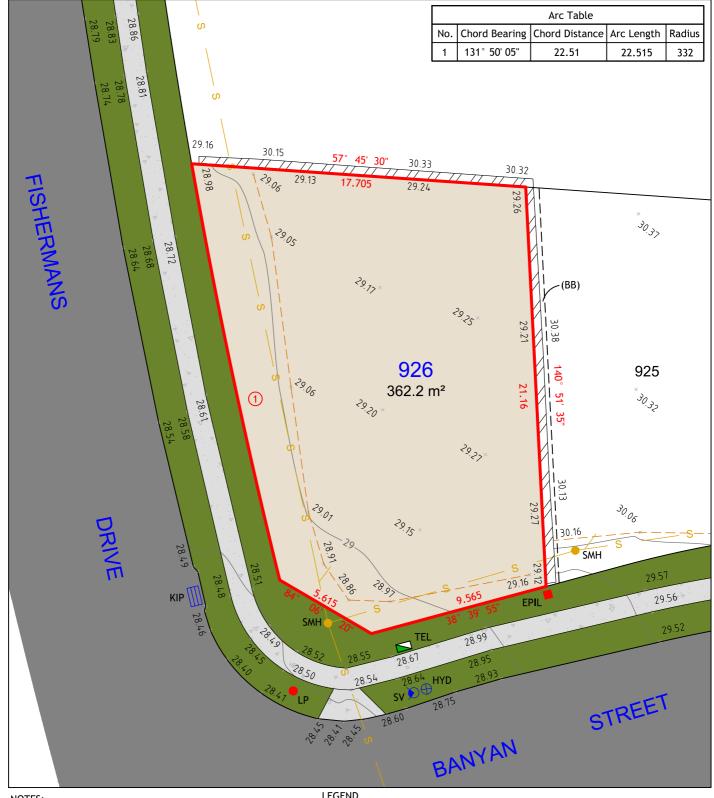


UNIT 7A 26 BALOOK DRIVE, BERESFIELD NSW 2322 Phone: 02 4964 4886



AHD 14/11/17 1:200 A4 Datum: Date:





NOTES:

 THIS PLAN IS SUITABLE FOR DETAILED PLANNING AND DESIGN AT THE SCALE/S STATED. THE PLAN MAY NOT BE SUITABLE FOR ANY OTHER PURPOSE OR FOR USE AT ANY OTHER SCALE/S.

2. SERVICES LOCATED ONLY WHERE VISIBLE.

 THE BOUNDARIES AND UNDERGROUND SERVICES SHOWN ARE APPROXIMATE ONLY. FURTHER SURVEY WILL BE REQUIRED IF CONSTRUCTION IS TO TAKE PLACE ON OR ADJACENT TO THE BOUNDARIES.

BOUNDARY LINE ADJACENT BOUNDARY EASEMENT SEWER TOP & TOE OF BANKS RETAINING WALL

TEL
EPIL
SMH
LP
KIP

⊗ HYD

SV

TELSTRA / NBN PIT ELECTRICAL PILLAR SEWER MANHOLE LIGHT POLE KERB INLET PIT HYDRANT STOP VALVE

(BB) RESTRICTION ON THE USE OF LAND 0.7 WIDE



26 BALOOK DRIVE, BERESFIELD NSW 2322 Phone: 02 4964 4886





Project No 17057
Drawing No Revision

awing No Revision